CHARTER TOWNSHIP OF YPSILANTI

PLANNING COMMISSION

7200 S. Huron River Drive, Ypsilanti, MI 48197

REGULAR MEETING AGENDA

Tuesday, May 24, 2022 6:30 P.M.

If you need any assistance due to a disability please contact the Planning Department at least 48 hours in advance of the meeting at planning@ytown.org or 734-485-3943.

- 1. CALL TO ORDER
- 2. ROLL CALL
- 3. APPROVAL OF THE MARCH 22, 2022 REGULAR MEETING MINUTES
- 4. APPROVAL OF AGENDA
- 5. PUBLIC HEARINGS
 - A. **DETROIT MOTOR PROPERTY OWNER LLC (aka DETROIT / ANN ARBOR KOA) 6680 BUNTON ROAD K-11-26-400-001 and -002** TO CONSIDER THE REQUEST FOR APPROVAL OF A CLASS A NON-CONFORMING USE DESIGNATION FOR EXISTING AND PROPOSED EXPANSION OF A CAMPGROUND AND RECREATIONAL VEHICLE PARK PER SECTION 1602 OF THE TOWNSHIP ZONING ORDINANCE
- 6. OLD BUSINESS
- 7. NEW BUSINESS
 - A. EAGLE CREST GOLF COURSE 1201 S HURON STREET K -11-37-420-004 TO CONSIDER PRELIMINARY SITE PLAN APPLICATION FOR AN EASTERN MICHIGAN UNIVERSITY GOLF TRAINING FACILITY. THE PROJECT WILL INCLUDE A NEW 12,000 SQUARE FOOT PERFORMANCE CENTER, REMODELING EXISTING CLUBHOUSE FACILITY, AND A 2,200 SQUARE FOOT ADDITION
- 8. OPEN DISCUSSION FOR ISSUES NOT ON THE AGENDA
 - A. CORRESPONDENCE RECEIVED
 - B. PLANNING COMMISSION MEMBERS
 - C. MEMBERS OF THE AUDIENCE
- 9. TOWNSHIP BOARD REPRESENTATIVE REPORT
- 10. ZONING BOARD OF APPEALS REPRESENTATIVE REPORT
- 11. TOWNSHIP ATTORNEY REPORT
- 12. PLANNING DEPARTMENT REPORT
- 13. OTHER BUSINESS
- 14. ADJOURNMENT



CHARTER TOWNSHIP OF YPSILANTI PLANNING COMMISSION Tuesday, March 22, 2022 6:30 pm

COMMISSIONERS PRESENT

COMMISSIONERS ABSENT

Bill Sinkule, Vice-Chair Elizabeth El-Assadi Gloria Peterson - Board Liaison Larry Doe Muddasar Tawakkul, President Larry Krieg, Secretary
Sally Richie

STAFF AND CONSULTANTS

Jason Iacoangeli, Planning Director
Belinda Kingsley, Director of Code Compliance
Megan Masson Minock, Carlisle Wortman Associates

i. CALL TO ORDER/ESTABLISH QUORUM

MOTION: Mr. Sinkule called the meeting to order at 6:30 pm.

II. APPROVAL OF JANUARY 11, 2022, REGULAR MEETING MINUTES

MOTION: Mr. Doe **MOVED** to approve the Regular Meeting Minutes for January 11, 2022. The **MOTION** was **SECONDED** by Ms. El-Assadi and **PASSED** by unanimous consent.

III. APPROVAL OF AGENDA

MOTION: Ms. El-Assadi **MOVED** to approve the agenda as presented. The **MOTION** was **SECONDED** by Ms. Peterson and **PASSED** by unanimous consent.

IV. PUBLIC HEARINGS

There were none.

V. CALL TO PUBLIC

- **a.** Lorisha Thornton expressed concern about the gun range coming to Ypsilanti due to the high rate of gun violence.
- **b.** Yann Button expressed concern over the planned gun range, agreeing with Lorisha Thornton, and suggested the Board think about what this would mean for the community.
- **c.** Rodrick Casey indicated that the people in his community did not wish for a gun range in the town and added that gun ranges were also locations for suicides.
- **d.** Henry McQueen expressed that funding going to the gun range should have been going to the education of young children.

- **e.** Rev. Dr. Laura Hunt expressed that promoting guns during this time was not a safe option.
- **f.** Anna Weatherspoon asked who would gain the benefits of a gun range and inquired about the purpose of the gun range.
- **g.** Rev. Anna Tayler McCannes expressed that they should not make a game of guns with the gun range and instead focus on activities and community centers for the children.

VI. <u>OLD BUSINESS</u> – None.

VII. <u>NEW BUSINESS</u>

a. RANGE USA -STAGE II - PLANNED DEVELOPMENT – 660 JAMES L. HART PARKWAY – K11-17-361-021 TO CONSIDER REQUEST TO AMEND THE PLANNED DEVELOPMENT STAGE
II APPROVAL ALONG WITH ASSOCIATED DEVELOPMENT AGREEMENT TO PROVIDE FOR
AN INDOOR GUN RANGE (INDOOR RECREATION), CLASSROOM, AND RETAIL SALES

Mr. Iacoangeli summarized the plan development process so far. The public hearing was on January 11 for this project. Stage One Approval was approved on March 1. He presented Stage 2 of the process for the Planning Commission's approval and added that they would review comments received from OHM and the Ypsilanti Community Utility Authority. He summarized how the Ypsilanti Township Fire Department, Washtenaw County Water Resources, and the Washtenaw County Road Commission had approved this project. The applicant still needed to pay the final invoices and pick up the required outside agency permits.

The site plan has not changed since the previous stage. It meets all the Zoning requirements and meets the approval of all outside agencies.

Mr. Sinkule asked if this was the space for the YMCA, and he responded that the proposed YMCA was to be located north of the Post office. Mr. Sinkule asked why the town of Ypsilanti rejected this project, and Mr. Iacoangeli answered that he was unaware.

Mr. Sinkule also asked if the gun range would negatively impact other future businesses nearby. Mr. lacoangeli responded that the property was currently a parking lot and that the development would be an improvement to the real property. It was Mr. lacoangeli's opinion that this business would not have a negative impact on the surrounding businesses one being Bank Supplies who sold the property and LaFontaine Automotive who was separated by a basin and woodlot.

Ms. El-Assadi asked for clarification on Phase 1 and its completion. She clarified that the Site plan was the same for stage 2. Mr. lacoangeli indicated that Phase 1 was completed, and the site plans were the same and said that the planning commission was to make sure that the plans were consistent and approved stage 2 development.

Mr. Tawakkul asked if the Board required a final approval step, and Mr. Iacoangeli responded that the final step would be would be for the Township Board to review the Stage II approval and the development agreement tied to the Site Plan.

Ms. Peterson added that the company had come to them, not the other way around. She indicated that the company was all about gun safety. She expressed gratitude for the update.

Mr. Tawakkul asked if there was an age restriction and security protocols. Mr. Iacoangeli responded that the people had to be of the legal age, which in the State of Michigan is 18.

Ms. El-Assadi inquired about more clarification on how the company met all ordinance provisions, and no special considerations were given. Mr. Iacoangeli responded yes.

MOTION: Mr. Doe **MOVED** to recommend approval of Stage 2 Planned Development of Final Site Plan to the Ypsilanti Township Board of Trustees for Range USA, an indoor gun range to be located at 660 James L. Hart Parkway, parcel K-11-17-361-021 as the plan is in conformance with the Stage I Planned Development approval. The recommendation has the following conditions:

- 1. Applicant shall provide a clean set of Final Site Plan drawings that incorporate all of the remaining comments from staff and outside agencies.
- 2. Interior and exterior camera systems shall be held for 45 days and available to law enforcement on request.
- 3. The development is to include a minimum of two (2) EV parking spaces as a part of the overall off-street parking arrangement.
- 4. Range USA will agree to use eco-friendly landscaping and landscaping products for the development.
- 5. Applicant shall obtain all applicable outside agency permits.

The MOTION was SECONDED by El-Assadi. Mr. Tawakkul (Nay), all others (Aye). Motion PASSED.

VII. OPEN DISCUSSION FOR ISSUES NOT ON THE AGENDA

A. CORRESPONDENCE RECEIVED – Mr. lacoangeli updated that the planning office had sent out correspondence. The Planning Commission received a letter from Van Buren Township regarding the Sumpter Road Corridor Plan. He announced that there was a PUD Public Hearing for two parcels on Clark Road and gave an invitation for the Planning Commission to attend their meeting on the senior housing unit project.

B. PLANNING COMMISSION MEMBERS - None

C. MEMBERS OF THE AUDIENCE - Alecia Dyer expressed concern over how they would hold the company accountable in the community and make sure an increase in gun sales would not lead to increased gun violence. She expressed concern over more gun range companies coming, and the businesses around the gun range may be affected. Ms. Dyer urged more time for consideration of this project. She expressed concern over the safety of the children over gun violence.

VIII. TOWNSHIP BOARD REPRESENTATIVE REPORT

None to report

IX. ZONING BOARD OF APPEALS REPRESENTATIVE REPORT

None to report

X. TOWNSHIP ATTORNEY REPORT

None to report

XI. PLANNING DEPARTMENT REPORT

Mr. Iacoangeli informed the Planning Commission that there were projects in the planning stage but none eligible for consideration for the April 12 meeting. Mr. Iacoangeli was asked about the Round Haus Pizza Shop. He added that the Round Haus project was always ongoing but based on the length of time since the project was approved that it would likely have to start over. Ms. Peterson inquired about the shipping container house, and Mr. Iacoangeli responded that he would contact those responsible for the project and have them remove all of the materials on-site and restore the lot. He would give the Commission and update at the next meeting.

Action Item: Mr. Iacoangeli will contact the company responsible for the shipping container house project and give the Planning Commission updates.

XII. OTHER BUSINESS

None to report

XIII. ADJOURNMENT

MOTION: Ms. Peterson **MOVED** to adjourn at 7:18 pm. The **MOTION** was **SECONDED** by Ms. El-Assadi and **PASSED** by unanimous consent.

Respectfully Submitted by: Minutes Services

CHARTER TOWNSHIP OF YPSILANTI

OFFICE OF COMMUNITY STANDARDS

Building Safety • Planning & Zoning • Ordinance Enforcement

Planning Commission Class A Non-Conforming Use – Detroit / Ann Arbor KOA 6680 Bunton Road, Ypsilanti, MI 48197 Parcel K-11-26-400-001 and 002

May 17, 2022

PLANNING REQUEST:

The applicant is requesting consideration of a Class A Non-Conforming Use agreement with Ypsilanti Township for an existing Campground and RV Park located at 6680 Bunton Road known locally as the Detroit / Ann Arbor KOA. This Class A Non-Conforming Use designation is to allow for site expansions in the future.

APPLICANT:

Detroit Motown Property LLC, Josh Weissenstein (Land Lease America) PO BOX 4392, Bozeman MT, 59772

SUMMARY OF REQUEST:

The property owner of 6680 Bunton Road, better known as Detroit / Ann Arbor KOA Campground and RV Park (the KOA), is seeking approval to be considered a Class A Non-Conforming Use. A Non-Conforming Use is defined by the Ordinance as "lots, structures, sites, or uses of land that do not conform to one (1) or more provisions of this Ordinance, but which were lawfully established prior to the date of adoption or amendment of this Ordinance. The KOA was lawfully established by the Township in July of 1976. The Planning Commission at the time voted to approve the site plan for the KOA which at the time was zoned Public Recreational Campground. Since that time the property has been re-zoned by the Township with subsequent zoning ordinance adoptions. Currently, the property is zoned R-3 One Family Residential. The current ordinance only allows for Campgrounds and RV parks on property zoned R-4 One Family Residential subject to conditions.



CROSS REFERENCES:

Township Zoning Ordinance:

Article XVIII. – Specific Use Provisions / Sec. 1852 Private or Public Recreation Vehicle Campground.

Article XXII. - Non-Conformities / Sec. 2202. - Class A Non-Conforming Designation.

Aerial Photograph(s) – 6680 Bunton **Not to scale



SUBJECT LOCATION:

The Detroit / KOA Campground and RV Park is located just to the south Textile Road on Bunton Road. Just to the north of Woodland Court.

SUBJECT SITE ZONING:

The parcel is currently zoned R-3, One Family Residential. The Campground and RV Park is a mix of rustic camp sites and RV sites clustered around unnamed water body.

ADJACENT USES, ZONING AND COMPREHENSIVE PLAN:

Direction	Use	Zoning	Future Land Use Designation
North	Mobile Home Park	MHP	Open Space Preservation
South	Residential	R-3	Open Space Preservation
East	Agricultural / Vacant	R-3	Open Space Preservation
West	Residential	PD	Open Space Preservation



Analysis:

The Class A Non-Conforming Designation has to meet the following conditions of eligibility:

- 1. A determination that the structure or use of land is nonconforming as defined in this ordinance. The use of the property is not an allowable use under the current standards although it was lawfully established in 1976 under a past Zoning Ordinance.
- 2. The nonconformity does not significantly depress the value of nearby properties. The use of the property as a Campground and RV Park has not had an effect to depress the property value of nearby homes or property in the neighborhood.
- 3. The nonconformity is not contrary to the public health, safety, and welfare. The use of the property as a Campground is not contrary to public health, safety, and welfare.
- 4. No useful purpose would be served by the strict application of requirements for such a nonconformity under this ordinance. The Campground use in this location is consistent with the Future Land Use plan and the designation of Open Space Preservation. No useful purpose would be gained by a strict application of the requirements for a nonconformity.
- 5. Signage: Signage associated with the use shall be in compliance with Section 2109 Signs. The current signage meets the requirements of the existing ordinance.
- 6. Plan for site improvements: A plan for site improvements has been submitted in accordance with Section 2115 (site plan review) and section 2206 (nonconforming sites). The Planning Commission will need to determine that the plans are sufficient.
- 7. Other conditions may be attached to the approval to assure that the structure or use of land does not become contrary to the public, health, safety or welfare, or spirit or purpose of the Zoning Ordinance. The Planning Department offers the following conditions be attached to the approval of the Class A Non-Conforming Use Agreement and Site Plan.
 - A Class A Non-Conforming Use Agreement shall be entered into between Detroit / Ann Arbor KOA and Ypsilanti Township that will pertain to the continued use of the property as a Campground and RV Park.
 - 2) No recreational vehicle (RV) shall be used as a permanent place of abode, or dwelling, for indefinite periods of time.
 - 3) The KOA will be required to register RV guests as extended stays after thirty (30) consecutive days and shall provide the Township with the list of extended stays and the length of stay at the Townships request.
 - 4) No external appurtenances or accessory buildings, such as sheds, carports, cabanas or patios may be attached to any RV.

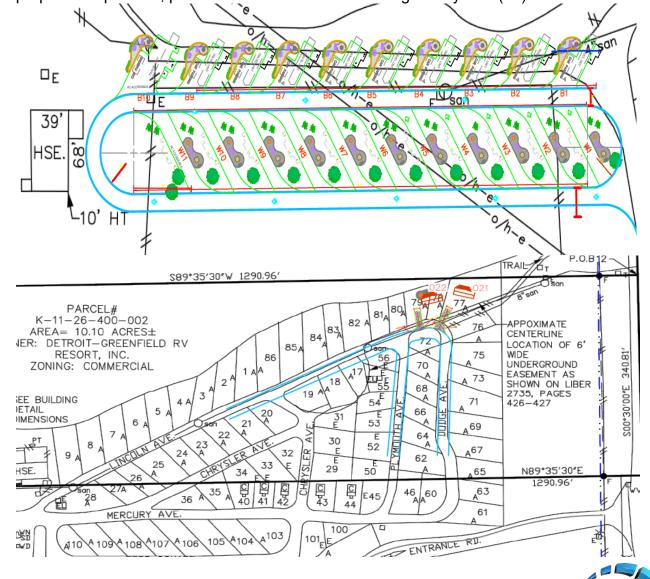


- 5) Applicant shall obtain all necessary building and other applicable permits including but not limited to building, electrical, mechanical, SESC, EGLE, zoning, etc.
- 6) The outdoor storage of RV's, boats, "pop-up "campers, or other recreation related vehicles is strictly prohibited on property.

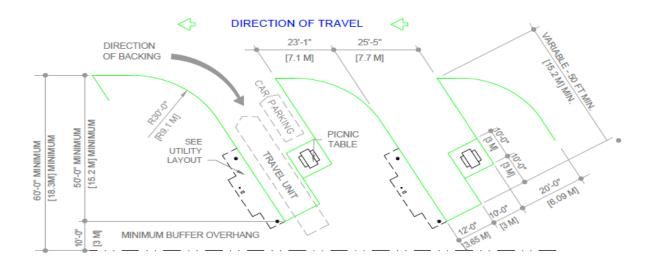
Site Plan Review:

The Detroit / Ann Arbor KOA has submitted Site Plan along with the Class A Non-Conforming Use request. The Planning Department has reviewed the Site Plan against the Zoning Ordinance and has the following comments:

The applicant has organized the site plan into two (2) project areas the East Expansion and Cabin addition. The West Expansion proposes the addition of twenty-one (21) RV spaces. Eleven (11) pull through – full hook up spaces, one (1) of which is ADA compliant. Ten (10) back in – full hook up spaces, one (1) of which is ADA compliant. The cabin addition proposes two (2) new cabins abutting the lake north of Entrance Rd. With both proposed expansion, patio sites will be included totaling twenty-four (24).

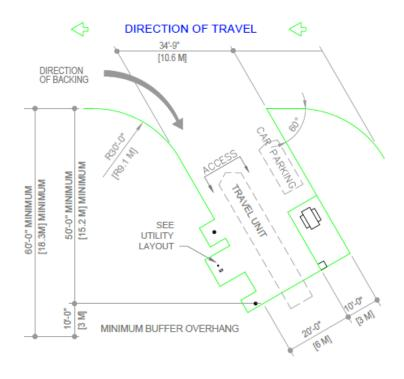


community of opportunity



VEHICLE/RV BACK-IN SITE 12'+20' - 60°

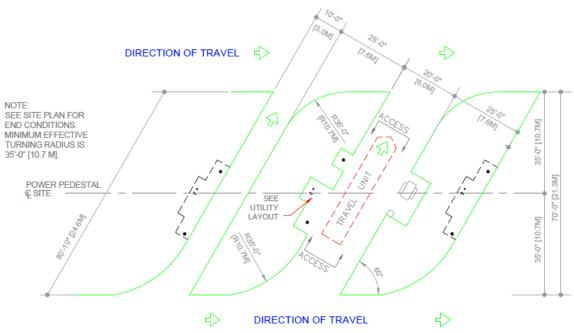
SCALE: 1" = 20'-0'



ACCESSIBLE VEHICLE/RV BACK-IN SITE - 60°

SCALF: 1" = 20'-0"

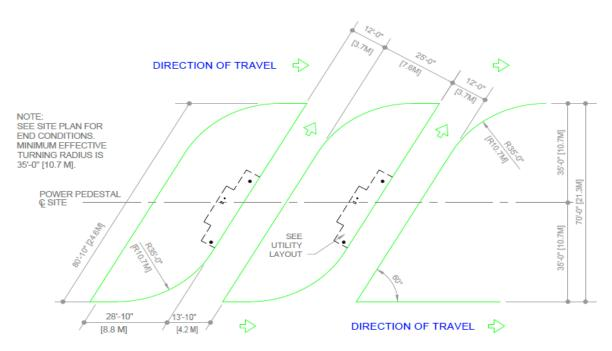




NOTE: USABLE LENGTH OF TRAVEL UNIT SPACE 75-0" [22.8 M]

70FT - ACCESSIBLE PULL-THROUGH SITE - 60°

SCALE: 1" = 20'-0" MARCH 2011



NOTE: USABLE LENGTH OF TRAVEL UNIT SPACE 75-0" [22.8 M]

12+25 70FT - PULL-THROUGH SITE - 60°

SCALE: 1" = 20'-0" APRIL 2016



Site Plan Review (Continued):

The West Expansion will maintain a setback of approximately 150ft. The existing storage building has a setback of approximately 15ft. The cabin additions located on the east side of the property will be setback approximately 25ft from the lake. The KOA Campground currently meets all setback standards per Article 11 – Specific Use Provisions. Sec. 1146. – Private or public recreation vehicle campgrounds: 5. Yard and setback requirements.

Recommendations:

We recommend administrative site plan approval with the following conditions:

- 1. Applicant must replace and maintain existing fence that runs along the southern property boundary with a 4' to 6' tall chain-link fence per Article 11 Specific Use Provisions. Sec. 1146. Private or public recreation vehicle campgrounds: 6. Buffers and landscaping. The Planning Commission has the discretion to request a specific fence material and height other than that listed above.
- 2. Seasonal RV storage on the west side of the property abutting the Village of Majestic Lakes Subdivision shall be prohibited.
- 3. All asphalt millings must be removed from the property. Any paving, grading, or movement of materials / soils need to go through Township review. All applicable reviews must be conducted and permits must be issued.
- 4. Applicant must pave and maintain the curtain entrance off of Bunton Rd.
- 5. Applicant must combine both parcels into one: K-11-26-400-001 & K-11-26-400-002.
- Applicant must provide landscaping per Article 11 Specific Use Provisions. Sec. 1146. – Private or public recreation vehicle campgrounds: 6. Buffers and landscaping.

Suggested Motions:

The following suggested motions are provided to assist the Planning Commission in make a complete and appropriate motion for this application. The PC may utilize, add or reject any portion of the suggested motion or any conditions suggest herein, as deemed appropriate.

Table:

"I move to table the request for 6680 Bunton Rd to grant Class A Non-Conforming Use Designation and site plan approval for the site expansion of 11 pull through – full hookup sites one (1) of which is handicap accessible, 10 back in – full hook up sites one (1) of which is handicap accessible, two (2) deluxe cabin sites, and 24 total patio sites."

Approve:

"I move to approve the request to grant Class A Non-Conforming Use Designation to 6680 Bunton Rd. and site plan approval for the site expansion of 11 pull through – full hookup sites one (1) of which is handicap accessible, 10 back in – full hook up sites one (1) of



which is handicap accessible, two (2) deluxe cabin sites, and 24 total patio sites with the following conditions:"

Denial:

"I move to deny the request to grant Class A Non-Conforming Use Designation to 6680 Bunton Rd. and site plan approval for the site expansion of 11 pull through – full hookup sites one (1) of which is handicap accessible, 10 back in – full hook up sites one (1) of which is handicap accessible, two (2) deluxe cabin sites, and 24 total patio sites with the following conditions:"

Respectfully Submitted,

Fletcher Reyher

Fletcher Reyher | Staff Planner



Charter Township of Ypsilanti Office of Community Standards 7200 S. Huron Drive, Ypsilanti, MI 48197 Phone: (734) 485-3943

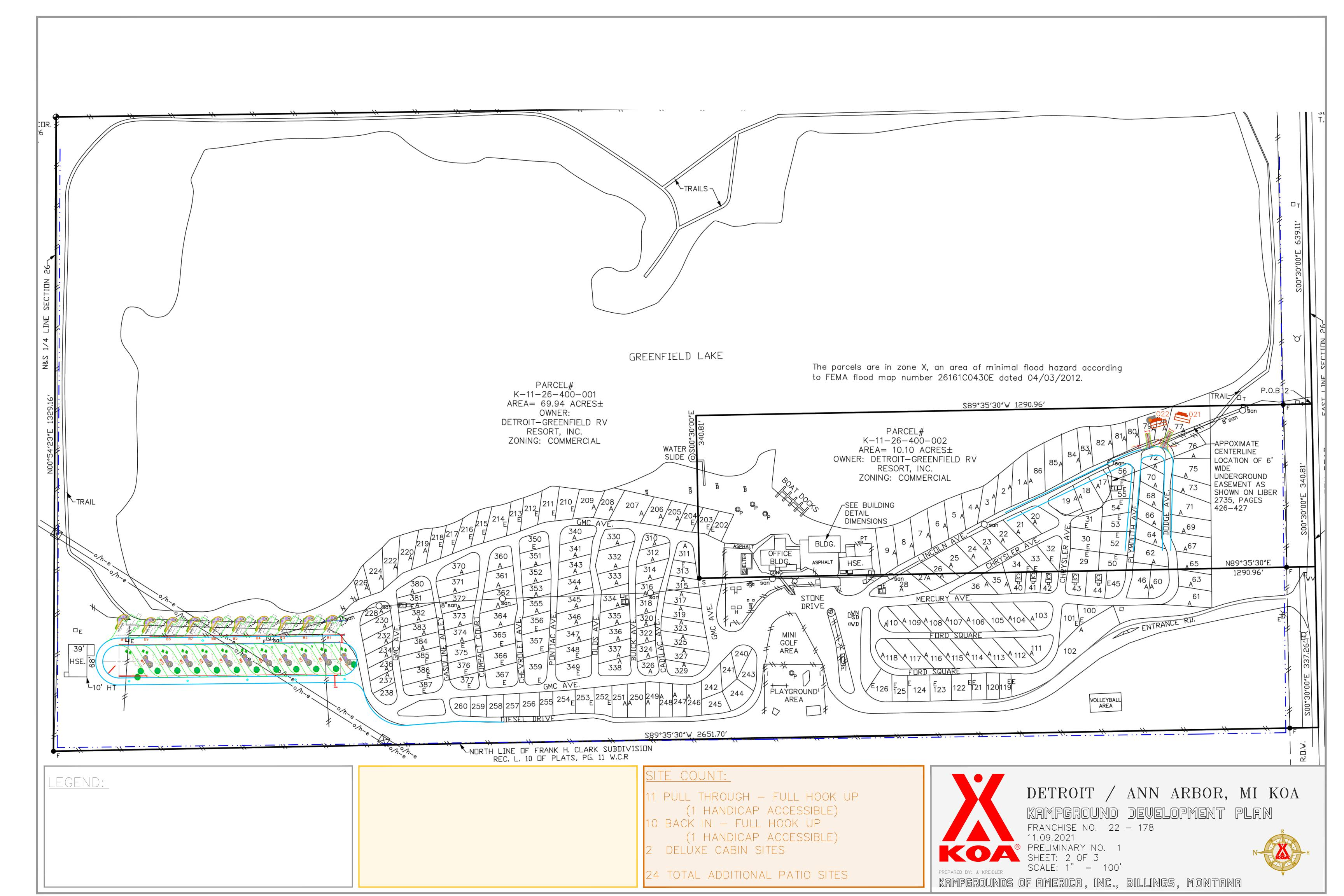
Website: https://ytown.org


CLASS A NON-CONFORMING DESIGNATION APPLICATION

Lot Number:	Parcel ID #: <u>K-</u> Subdivision:	₁₁₋ 26-400-001 and (002	Zoning R3
II. APPLICANT INFORMATION				
Applicant: Detroit Motown Proper	ty Owner LLC	Phone:		
Address: 6680 Bunton Road	City	Ypsilanti	_ State:	: <u>Ml</u> Zip: <u>48197</u>
Fax: Email				
Property Owner: Detroit Motow	n Property Owner LLC City:	Phone:		 _
Address: PO Box 4392	City:	Bozeman	_ State:	: <u>MT</u> Zip: <u>59772</u>
Fax: Email	: josh@landleaseamerica.com			
III. FEES				
Total: \$2,000	Breakdown of f	ee: Non-refundable		\$ 1,000
, , , , , , , , , , , , , , , , , , ,		Refundable:	='	\$ 1,000
☐ If applicant	of all record owner(s) and proof or is not the fee-simple owner, the this application.		ization	for application must k
Scaled and accurate surve other improvements. A site plan re Section 211!	ey drawing, correlated with a legal equired, if requested by the plannic of the zoning ordinance:	ng commission, which sh Attached	all mee Not Ap	et all the requirements plicable

Please note: Application cannot be appealed to the Zoning Board of Appeals. If denied by the Planning Commission, reapplication can be made to the Planning Commission after 365 days, after the date of this application, except on the grounds of new evidence or proof of changed conditions found by the Planning Commission to be valid.









WEST EXPANSION

- 18 PULL THROUGH FULL HOOK UP
- (2 HANDICAP ACCESSIBLE) 8 BACK IN — FULL HOOK UP
 - (1 HANDICAP ACCESSIBLE)

26 TOTAL ADDITIONAL PATIO SITES



DETROIT / ANN ARBOR, MI KOA
KAMPGROUND DEVELOPMENT PLAN

FRANCHISE NO. 22 - 178 11.09.2021

11.09.2021
PRELIMINARY NO. 1
SHEET: 1 OF 4
SCALE: 1" = 20'

PREPARED BY: J. KREIDLER

SCALE: 1" = 20'

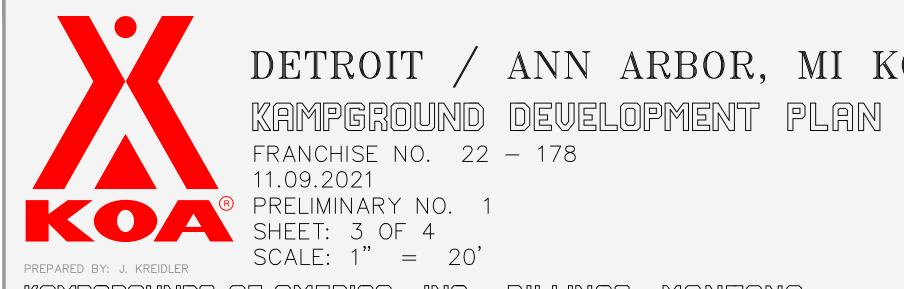
KAMPGROUNDS OF AMERICA, INC., BILLINGS, MONTANA





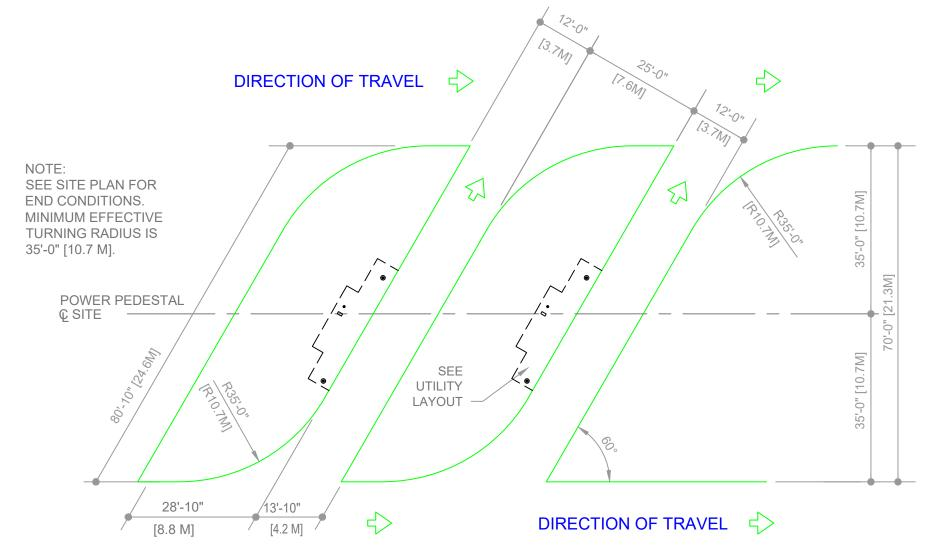
CABIN ADDITIONS

2 ADDITIONAL CABIN SITES



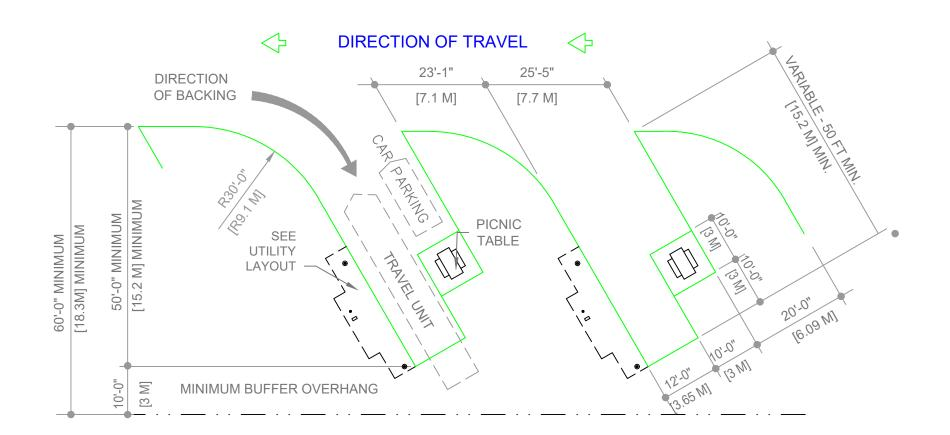
DETROIT / ANN ARBOR, MI KOA

SCALE: 1" = 20'
KAMPGROUNDS OF AMERICA, INC., BILLINGS, MONTANA



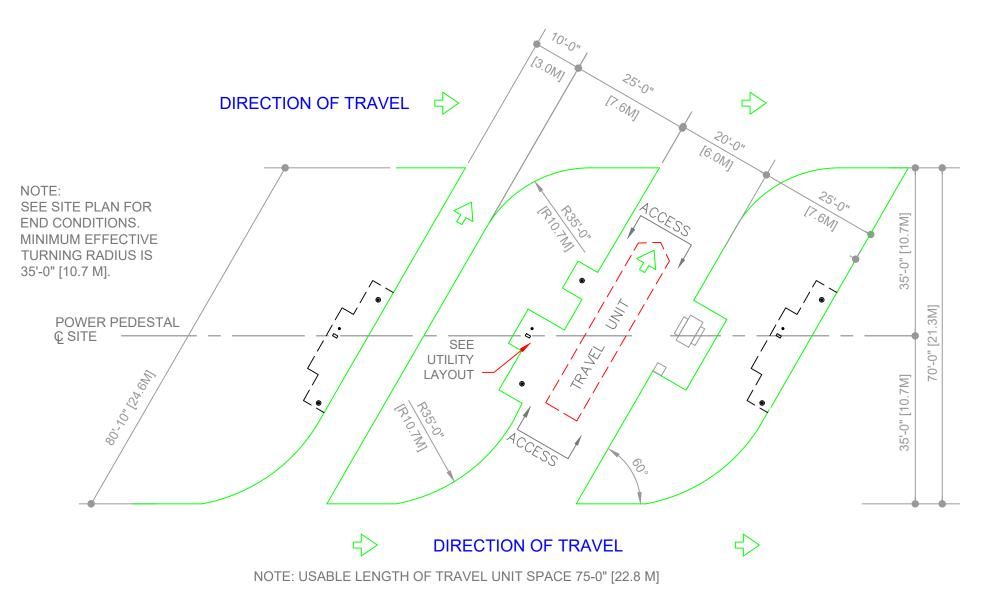
NOTE: USABLE LENGTH OF TRAVEL UNIT SPACE 75-0" [22.8 M]

12+25 70FT - PULL-THROUGH SITE - 60° SCALE: 1" = 20'-0" APRIL 2016



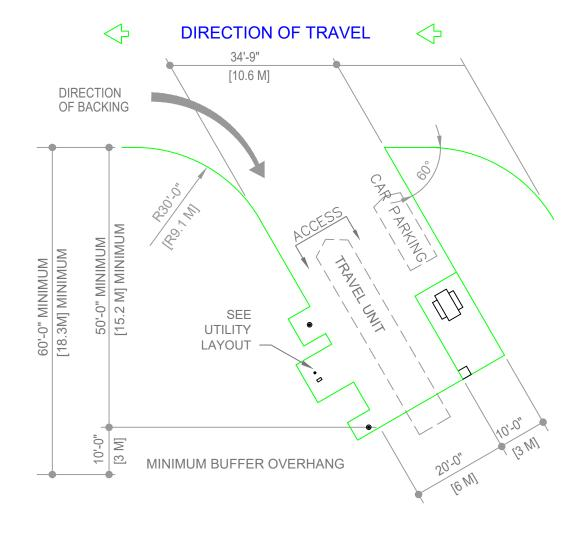
VEHICLE/RV BACK-IN SITE 12'+20' - 60°

SCALE: 1" = 20'-0"



70FT - ACCESSIBLE PULL-THROUGH SITE - 60°

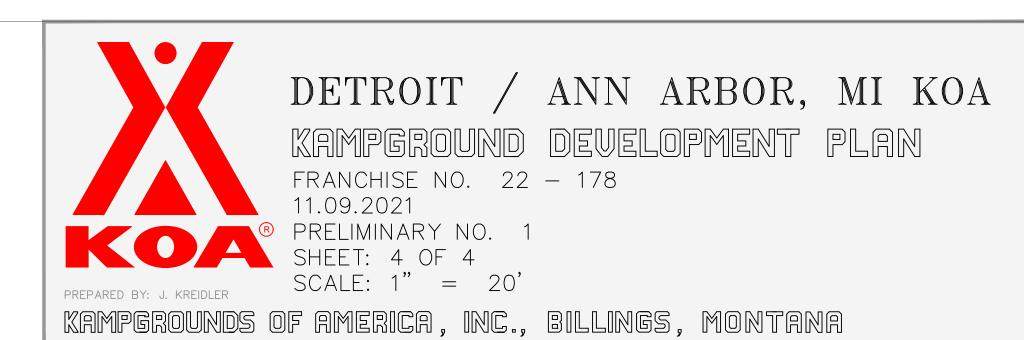
SCALE: 1" = 20'-0" MARCH 2011



ACCESSIBLE VEHICLE/RV BACK-IN SITE - 60°

SCALE: 1" = 20'-0"





CHARTER TOWNSHIP OF YPSILANTI

OFFICE OF COMMUNITY STANDARDS

Building Safety • Planning & Zoning • Ordinance Enforcement

Staff Report EMU Golf Facility 1201 S. Huron River Drive Preliminary Site Plan Review

May 16, 2022

CASE LOCATION AND SUMMARY

The Planning Department is in receipt of a preliminary site plan application from Scott Storrer from Eastern Michigan University for a golf training facility to be located at the Eagle Crest golf course at 1201 S. Huron Street. The applicant is seeking approval to a new 12,000 square foot performance center for the Eastern Michigan University Golf Program. The project would also include remodeling the existing clubhouse facility to install four (4) golf simulators for year round use. The remodel would include a new 2,200 square foot addition.

APPLICANT

Scott Storrer Eastern Michigan University 875 Ann Street, 204 Pierce Hall Ypsilanti MI, 48197

CROSS REFERENCES

Zoning Ordinance citations:

- Article V, Form Based Districts (Town Center TC)
- Article IX, Site Plan Review

ANALYSIS

The plan has been reviewed by Township staff and consultants in accordance with our procedures.

Planning Consultants (Carlisle/Wortman Associates): CWA reviewed the preliminary site plan and has recommended approval in their letter dated April 19, 2022. All of CWA's comments have been addressed by the applicant.

Engineering Consultants (OHM): The Township Engineer recommended approval for this stage of the process in their April 26, 2022 review letter. OHM has provided preliminary detailed engineering comments that will be addressed at the time of Final Site Plan and Detailed Engineering.

Ypsilanti Community Utilities Authority: YCUA reviewing agent Scott Westover has recommended preliminary site plan approval in a letter dated April 29, 2022. YCUA still has some outstanding comments with regard to the sanitary sewer design. The comments will need to be addressed at the time of Final Site Plan and Detailed Engineering.

Ypsilanti Township Fire Department: YTFD Fire Marshall Steve Wallgren recommends preliminary site plan approval with the conditions that a Knox Box be installed on the new building and that Fire Suppression Calculations are provided during the Building Permit review process.

Washtenaw County Water Resources Commission: WCWRC reviewing agent Theresa Marsik has comments as they pertain to a resubmittal of plans in a letter dated August 12, 2021. The applicant is continuing to work with WCWRC to resolve outstanding issues with regard to storm water. The applicant will have to secure final approval prior to be approved for Final Site Plan and Detailed Engineering.

Washtenaw County Road Commission: The Road Commission will not be requiring a permit for this project as it will not substantially contribute to additional traffic. See email dated July 6, 2021 from Project Manager Gary Streight.

<u>Suggested motions:</u> The following suggested motions and conditions are provided to assist the Planning Commission in making the most appropriate motion for this application. The Commission may utilize, add or reject any conditions suggested herein, as they deem appropriate.

Preliminary Site Plan Approval

Motion to table:

"I move to table the request for **Preliminary Site Plan** approval for the EMU Golf Training Facility based on.....

Motion to approve:

"I move to approve the request for a **Preliminary Site Plan** for the EMU Golf Training Facility to be located at 1201 S. Huron Street, parcel K-11-37-420-004 with the following conditions:

- 1. Applicant shall address remaining review comments from consultants, agencies, and departments.
- 2. Applicant shall obtain all applicable outside agency permits.

Motion to deny:

"I move to deny the request for **Preliminary Site Plan** approval for the EMU Golf Training Facility to be located at 1201 S. Huron Street, parcel K-11-37-420-004, due to the following reasons:

Ι	
2.	

Respectfully submitted,

Jason Tacoangeli

Jason Iacoangeli, AICP Planning Director

Planning Director's Report

	Project Name: EMU Golf Training Facility (GameAbove)						
	Location:	1201 S. Huron Street					
	Date:	05.05.2022					
✓ Full Preliminary Site Plan Review # 2 Rezoning Sketch Preliminary Site Plan Review # Tentative Preliminary Plat Administrative Preliminary Site Plan Review # Final Preliminary Plat Detailed Engineering/Final Site Plan Review # Final Plat Process Special Use Permit Planned Development Stage I Public Hearing Planned Development Stage II							
Contact	/ Reviewer	Consultants, Departments, & Agencies	Approved	Approved with Conditions	Denied	N/A	See email/letter attached or comments below
Jason Iaco Planning		Township Planning Department		\checkmark			See Directors Comments Below
Carlisle/V Associate		Planning Consultant	✓				See letter dated 04.19.22
OHM / St		Engineering Consultant	✓				See letter dated 04.26.2022
Steve Wa Fire Mars		Township Fire Department		\checkmark			See letter dated 07.06.2021
Dave Bel Building	Official	Township Building Department				✓	
Brian Mc Deputy A	ssessor	Township Assessing Department				√	
Scott West Engineeri	stover, ing Manager	Ypsilanti Community Utilities Authority		\checkmark			See letter dated 04.26.2022
Gary Stre Manager	eight, Project	Washtenaw County Road Commission				✓	See email dated 07.06.2021
Theresa N Stormwat	Marsik, ter Engineer	Washtenaw County Water Resources Commission				\checkmark	Plans under Storm Water Review
	ury, Permit	Michigan Department of Transportation				✓	

Planning Director's Recommended Action:

At this time EMU Golf Training Facility is eligible for consideration for Preliminary Site Plan approval by the Planning Commission. This project is being placed on the Planning Commission agenda for Tuesday, May 24th 2022 at the regularly scheduled meeting. It would be the Planning Departments recommendation that the Planning Commission grant Preliminary Site Plan approval as this project meets the conditions of Township Zoning Ordinance for a facility of this type. The approval should be contingent on the applicant addressing the remaining engineering comments required as a part of the Final Site Plan / Detailed Engineering Design.



117 NORTH FIRST STREET SUITE 70 ANN ARBOR, MI 48104 734.662.2200 734.662.1935 FAX

Date:

June 21, 2021

April 19, 2022

Preliminary Site Plan For Ypsilanti Charter Township, Michigan

Applicant: Scott Storrer, EMU

Project Name: EMU Golf Practice Facility

Plan Date: June 10, 2021

Location: 1201 S. Huron Street

Zoning: RM-2, Multiple Family Residential

Action Requested: Preliminary Site Plan Approval

PROJECT AND SITE DESCRIPTION

An application has been submitted for an addition to the Eagle Crest Golf Course clubhouse and the construction of a new +/- 12,000 sq/ft player performance center to be used by the men's and women's Eastern Michigan University golf teams. The purpose of the 758 sq/ft clubhouse addition is to install four (4) golf simulators.

The new player performance center is a multi-purpose building that includes two levels. The first level includes meeting rooms, coaches room, players lounge, and a kitchenette. The second level includes the short game practice areas, hitting stations, two (2) simulators, locker room, bag racks, and club fixing area.

The proposed addition and new building are located just east of the existing clubhouse. The area of the addition and new facility is currently grass. Other site improvements include new landscaping and lighting. Due some small reconfiguring of the parking lot the applicant will lose three (3) parking spaces. The proposed addition and new building are considered permitted uses.

In 1986, the Township and Eastern Michigan University entered into an agreement where the Township would lease the property to the University to develop the hotel and conference center and the golf course. I have read the agreement and do not think the addition or new player performance center are in violation of any land use regulations in the agreement. In previous reviews, we had asked the applicant to clarify what should happen to the buildings and their use if there is a change in user, especially the performance center.

Their response:

The addition and new building are proposed to enhance and supplement the opportunities for golfers from both the general public and Eastern Michigan University students. Given the specialized nature of the site and buildings, the potential for a change in use is highly unlikely. The use of the facility does not change whether the University is using it or not.

Location of Subject Property:

General Location of proposed work:



Surrounding Property Details:

The proposed golf facility is completely surrounded by the golf course, and hotel. Surrounding uses and zoning to the entire property include:

Direction Zoning		Use	
North	RM-2	Township Park	

South	NA / IRO	Ford Lake / Vacant		
East	NA	Ford Lake		
West	B3	Various Commercial Uses		

Size of Site:

The total area of the subject site is +/-140 acres

Current Use of Site:

The site is currently Golf Course and Hotel

Proposed Use of Site:

Golf Course and Hotel with additional accessory uses

MASTER PLAN

The future land use plan designates the proposed site as a Township Core, which is intended to be the central core of the township. It includes the governmental center of the township with the Civic Center, County Courthouse, and the district library. Huron Street and the immediately surrounding area is meant to host a mix of uses from multiple-family residential to commercial to light industrial. The continued and improved use of the property is consistent with the Master Plan.

Items to be Addressed: None

NATURAL RESOURCES

The area of the proposed work is turf grass. No natural resources exist at this location.

Items to be Addressed: None

HEIGHT, BULK, DENSITY AND AREA

Bulk requirements are set forth in Sec 306.

		Required /	Provided	Complies with
		Allowed		Ordinance
Setback	Front	30 feet	+30 feet	Compiles
	Rear	30 feet	+30 feet	Complies
	Side	30 feet	+30 feet	Complies
Building Height (Feet)		35 feet	+/- 28 feet as	Complies
			measured in the	
			zoning ordinance	
Building Height	(Stories)	3	2	Complies

The addition and new building meet the requirements of the RM-2 zoning district.

Items to be Addressed: None

SITE ACCESS, CIRCULATION, AND TRAFFIC IMPACTS

The site will be accessed by the existing driveway and parking lot. There are no changes to access and circulation.

Items to be Addressed: None

PARKING AND LOADING

Section 13.06.G of the Zoning Ordinance requires:

Parking

	Required	Provided	Compliance
Golf Course w restaurant	Six for each one golf hole and one for each one employee, plus spaces required for each accessory use such as a restaurant or bar. 18 x 6 + 6 employees: 114 spaces	155	Complies
Restaurant	One for each 75 square feet of usable floor area or one for each two persons allowed within the maximum occupancy load as established by local, county or state fire, building or health codes, whichever is the greater. 1,275 sq.ft / 75 = 17 spaces		
Barrier Free	8	8	
Total	131	155 including 8 ADA spaces	

The site is currently under parked by ordinance requirements. In addition, the applicant notes that the simulator will be used in inclement weather, when the course is not open or playable, so the use will be non-concurrently with primary use of the golf course. Parking is sufficient.

Items to be Addressed: None

LIGHTING

A lighting plan is provided. New lighting includes thirty-eight (38) undermounted lights; and seven (7) bollard lights. Photometric levels and light fixture meet ordinance requirements.

Items to be Addressed: None

LANDSCAPING AND OPEN SPACE STANDARDS AND REQUIREMENTS

	Required	Provided	Complies
Plan prepared and	Plan prepared and	Plan was not	Complies
stamped by	stamped by	stamped by a	
registered Landscape	registered Landscape	registered architect	
Architect	Architect		
General: 1 tree per	7,414 sq/ft = 7 trees,	7 trees and 15 shrubs	Complies
1000 sf of lawn area	15 shrubs		
and 1 shrub per 500			
sf of lawn area			

Items to be Addressed: None

FLOOR PLANS AND ELEVATIONS

Floor plans and elevations have been provided. The performance center and simulator addition is proposed with the same materials of masonry siding, aluminum louver, aluminum siding, and glass.

In previous reviews we noted that for the simulator addition, the south elevation is the visual interesting elevation with lots of glass as it looks out over the golf course, but the northern elevation facing the parking lot is rather stark. We asked for consideration of some form of fenestration or is that not possible due to the direction and layout of the simulators?

For the performance center, we noted that the north, south, and east elevations incorporate glass, however, the western elevations which will be visible from the hotel parking lot has no

windows or openings. Is there a way to incorporate some form of fenestration on the western elevation?

The applicant noted that the simulators are located on the northern elevation and adding additional fenestration is not possible. For the performing center they note that the western elevation is the driving practice area and so they want to limited glass due to damage by golf balls. They note large glass curtain walls have been provided along the northern and southern elevations to compensate for lack of transparency along western elevation.

Items to be Addressed: None

DUMPSTER ENCLOSER AND OTHER FEATURES

The applicant does not indicate a new dumpster for this use. The applicant confirms that the existing dumpers will be used.

Items to be Addressed: None

STORMWATER AND UTILITIES

We defer to the Washtenaw County Water Resource Commission, Township Engineer and YUCA regarding stormwater and utilities.

We defer to the appropriate agencies for further comment of stormwater and utilities.

RECOMMENDATIONS

We strongly support the significant investment and recommend preliminary site plan approval.

CARLISLE/WORTMAN ASSOC., INC.

Benjamin R. Carlisle, AICP, LEED AP

Principal



April 26, 2022

Mr. Jason Iacoangeli Township Planning Director Charter Township of Ypsilanti 7200 S. Huron River Drive Ypsilanti, MI 48197

RE: EMU Golf Training Facility

1201 Huron St, Ypsilanti, MI 48197

Site Plan Review #2

Dear Mr. Iacoangeli:

We have completed the second site plan review of the plans dated April 14, 2022 and received by OHM Advisors on April 18, 2022.

At this time, the plans are <u>recommended</u> for approval. The following comments shall be addressed in the detailed engineering submittal process.

A brief description of the project has been provided below (Section A), followed by preliminary detailed engineering comments (Section B) and a list of anticipated required permits and approvals (Section C). Comments in Section B are detailed in nature, do not influence the overall site layout, and can be addressed during the detailed engineering drawing submittal.

A. PROJECT AND SITE DESCRIPTION

The project is proposing a new building to the northeast of the Marriott Hotel and west of the Eagle Crest Golf Club, which will be used as an indoor Game Above Golf Performance Center; additionally, a 2200 square-foot addition to the existing Eagle Crest Golf Club is also proposed, with the intent of housing golf simulators. The south section of the existing parking lot is to be removed for construction and reconstructed after the building is finished. The applicant is proposing private sanitary sewer, water main, and storm sewer.

B. PRELIMINARY DETAILED ENGINEERING PLAN COMMENTS

The following comments shall be addressed by the applicant during the detailed engineering drawing submittal, and do not affect the recommendation for approval to the Township of Ypsilanti Planning Commission. It should be noted that this is not an all-inclusive list and additional comments may be generated as new information is presented.

- 1. The applicant shall provide profiles for all utilities (water, sanitary, and storm sewer) on the plans. These profiles shall include diameters, materials, lengths, slopes, and services. In addition, the hydraulic grade lines shall be clearly indicated on all storm sewer profiles.
- 2. The applicant shall provide a utility crossing table with the engineering submittal to ensure proper clearance between existing and proposed utilities.



- 3. The applicant shall note that a minimum of 10-ft horizontal separation between watermain and sanitary and storm sewers. Additionally, a minimum of 5-ft horizontal separation shall be provided between the water main and other underground utilities.
- 4. The applicant shall provide proposed drainage area and updated storm water calculations to ensure that the increase in impervious surface can be properly managed with the existing infrastructure and detention basins. Additionally, the applicant shall show all roof drains on the plan to verify the drainage course.
- 5. The applicant shall provide the dimensions of the barrier free space and spot elevations at all four corners of proposed barrier-free parking space, access aisle, ramps, and level landings, as well as at 50-foot intervals along all sidewalks to ensure ADA compliance. The applicant shall note that the cross slope shall not exceed 2%.
- 6. The applicant shall include all pavement, sidewalk, and curb and gutter details within the plan set.
- 7. The applicant shall note that proposed landscaping shall not be placed directly above any existing or proposed utilities and shall revise accordingly.
- 8. The applicant shall provide an engineer's estimate of probable cost for the project with the final detailed engineering submittal.
- 9. Applicable Ypsilanti Township Standard Detail Sheets, including SESC, shall be included in the plan set. The applicant shall verify any details provided on the plan set do not conflict with the Ypsilanti Township Standard Detail Sheets. If so, the Ypsilanti Township Standard Detail Sheets shall govern.

C. REQUIRED PERMITS & APPROVALS

The following outside agency reviews and permits will be required for the project. Copies of any correspondence between the applicant and the review agencies, as well as the permit or waiver, shall be sent to both the Township and OHM Advisors (email: elliot.smith@ohm-advisors.com).

- ▼ Ypsilanti Community Utilities Authority (YCUA): Will require review and approval for the proposed water and sanitary main.
- **▼ Ypsilanti Township Fire Department:** Review and approval is required.
- Washtenaw County Water Resources Commissioner's Office (WCWRC): Review and approval may be required.
- Michigan Department of Environment, Great Lakes & Energy (EGLE): An EGLE Act 399 and Part 41 permit will be required for construction of all water main and sanitary sewer systems improvements.
- ▼ **Ypsilanti Township Office of Community Standards:** A Soil Erosion and Sedimentation Control permit shall be secured from the Ypsilanti Township Office of Community Standards.
- The Township's Planner will inspect the landscaping for this site.
- If dewatering should be needed, the contractor/applicant shall be responsible for obtaining necessary approvals from the Township and the Township Engineer, permission from all impacted adjacent properties and/or permits from MDOT, WCWRC's Office, or the WCRC.
- Record plans shall be provided to the Township Engineer following the completion of construction.



Should you have any questions regarding this matter, please contact this office at (734) 466-4580.

Sincerely, OHM Advisors

Matthew D. Parks, P.E.

Elliot R. Smith, P.E.

MDP/ERS/seb

cc: Amy Steffens, Township Planning and Development Coordinator

Fletcher Reyher, Township Staff Planner Doug Winters, Township Attorney Steven Wallgren, Township Fire Marshall File

CHARTER TOWNSHIP OF YPSILANTI FIRE DEPARTMENT

BUREAU OF FIRE PREVENTION

222 South Ford Boulevard, Ypsilanti, MI 48198



July 6, 2021

Jason Iacoangeli, Planning Director Charter Township of Ypsilanti 7200 S. Huron River Drive Ypsilanti, MI 48197

RE: Preliminary (non-residential) Site Plan Review #1

Project Name: EMU Golf Training Facility

Project Location: 1201 Huron St. Ypsilanti, MI 48197

Plan Date: 6/10/2021
Project Number: 76040012
Applicable Codes: IFC 2018
Architect: Progressive AE

Architect Address: 1811 Four Mile Rd. Grand Rapids, MI 49525

Status of Review

Status of review: Approved Conditionally (see comments)

Site Coverage - Hydrants

Comments: The proposed new building: IFC 2018 requires at least one hydrant to be no closer than 40 feet from the FDC and no farther than 100 feet from the FDC.

The proposed addition: Fire suppression calculations will need to be provided to show that the proposed additional fire suppression heads can be supported by the existing supply demand.

Site Coverage - Access

Comments: Meets IFC 2018

Interior

Comments: Looking forward to seeing the interior plan set.

Sincerely,

Dan Kimball, Fire Marshal

Charter Township of Ypsilanti Fire Department

CFPS, CFI II, CFPE



YPSILANTI COMMUNITY UTILITIES AUTHORITY

2777 STATE ROAD YPSILANTI, MICHIGAN 48198-9112 TELEPHONE: 734-484-4600 WEBSITE: www.ycua.org

April 29, 2022

VIA ELECTRONIC MAIL

Mr. Jason Iacoangeli, Planning Director Office of Community Standards CHARTER TOWNSHIP OF YPSILANTI 7200 S. Huron River Drive Ypsilanti, MI 48197

Re: Preliminary (non-residential) Site Plan Review #2

EMU Golf Training Facility at Eagle Crest

Charter Township of Ypsilanti (Plan Date: 04-14-2022)

Dear Mr. Iacoangeli:

In response to the electronic mail message from your office dated April 18, 2022, we have reviewed the referenced plans with regards to water supply and wastewater system design The plans are acceptable to the Authority for this stage of review. However, the following commentsneed to be addressed by the Applicant and/or the Applicant's design engineer prior to Detailed Engineering plans being deemed acceptable to the Authority.

- 1. The proposed sanitary sewer design is unacceptable. The design does not appear to satisfy either of the following requirements:
 - a. The 0.8 depth flow line of gravity sanitary sewers shall be matched at structures when changing sizes of gravity sanitary sewers.
 - b. An allowance of 0.1' in grade shall be made for loss of head through a manhole where gravity sanitary sewer horizontal alignment is deflected 30 degrees or more. It is believed that a 10" diameter sanitary sewer installed at the minimum allowable slope of 0.3% will be required.
- 2. The minimum grade for building sewers is 1% for 6" diameter pipe and 2% for 4" diameter pipe.

Connection fees will be determined as part of a future review once more accurate information is presented, in particular proposed building sizes. Please note that the connection fees must be paid to the Authority by the Applicant, with a receipt delivered to the Township, before either the building or soil and grading permit is issued. The construction phase escrow deposit and associated fees and deposits and the entity responsible for maintaining those accounts will be determined during the Detailed Engineering phase of the project in conjunction with your office and the Township Engineer. Should there be any questions please contact this office.

Sincerely,

Soot Digital Senature

SCOTT D. WESTOVER, P.E., Engineering Manager Ypsilanti Community Utilities Authority Mr. Jason Iacoangeli CHARTER TOWNSHIP OF YPSILANTI April 29, 2022 Page 2

Enclosures as noted

cc: Mr. Luke Blackburn, Mr. Mike Shaffer, File, YCUA

Ms. Belinda Kingsley, Charter Township of Ypsilanti

Mr. Eric Copeland, Mr. Dan Kimball, Township Fire Department

Mr. Matt Parks, P.E., Township Engineer

Mr. Scott Storrar, EMU, Applicant

Mr. Steve Teitsma, P.E., Applicant's design engineer

G:\CDproj\YpsiTwp\2021 - EMU Golf Training Facility\PNRSP Rev#2.docx

RE: EMU Golf Training Facility / Clubhouse Addition - Preliminary Site Plan Review #1 - 06.17.2021

From : Streight, Gary <streightg@wcroads.org>

Tue, Jul 06, 2021 01:44 PM

1 attachment

Subject: RE: EMU Golf Training Facility / Clubhouse Addition -

Preliminary Site Plan Review #1 - 06.17.2021

To: Belinda Kingsley

 bkingsley@ytown.org>, Elliot Smith

<Elliot.Smith@ohm-advisors.com>

Cc: jason <jiacoangeli@ytown.org>, Michael Radzik

<mradzik@ytown.org>

CAUTION: This email originated from outside of the organization. Do not click links or open attachments unless you recognize the sender and know the content is safe.

Belinda,

This site will not require a permit from our office as the addition will not substantia contribute to the existing traffic.

Gary Streight, P.E.Project Manager



Washtenaw County Road Commission 555 N. Zeeb Road, Ann Arbor, Michigan

Direct: (734) 327-6692 | Main: (734) 761-1500

wcroads.org | Follow us on Facebook

From: Belinda Kingsley

 kingsley@ytown.org>

Sent: Friday, July 2, 2021 8:49 AM

To: Elliot Smith <Elliot.Smith@ohm-advisors.com>; swestover@ycua.org; Streight,

<streightg@wcroads.org>

Cc: jason <jiacoangeli@ytown.org>; Michael Radzik <mradzik@ytown.org>

Subject: Re: EMU Golf Training Facility / Clubhouse Addition - Preliminary Site Plan

#1 - 06.17.2021

[External Sender]

Good morning,

As we head into the holiday weekend, we wanted to remind you that we have reque comments back on the EMU Golf Training Facility Site Plan on Tuesday, July 5, 202

Have a great weekend!

Thank you,

Belinda Kingsley

Belinda Kingsley Planning & Development Coordinator Charter Township of Ypsilanti 734-485-3943

From: "jason" < jiacoangeli@ytown.org >

To: "Benjamin Carlisle" < bcarlisle@cwaplan.com >, "Elliot Smith" < Elliot.Smith@ohn





WATER RESOURCES COMMISSIONER 705 North Zeeb Road P.O. Box 8645 Ann Arbor, MI 48107-8645

> email: <u>drains@ewashtenaw.org</u> http://drain.ewashtenaw.org

HARRY SHEEHAN Chief Deputy Water Resources Commissioner

SCOTT A. MILLER, P.E. Deputy Water Resources Commissioner

Telephone 734.222.6860 Fax 734.222.6803

August 12, 2021

Mr. Steve Teitsma, P.E. Progressive AE 1811 4 Mile Road NE Grand Rapids, Michigan 49525 RE: EMU Golf Training Facility Ypsilanti Township, Michigan WCWRC Project No. 7600

Dear Mr. Teitsma:

This office has reviewed the provided drainage area maps and runoff calculation worksheets W1 and W2 for the above-referenced project to be located in Ypsilanti Township. These plans have a file number of 76040012, a print date of July 29, 2021, and were received via e-mail on July 29, 2021. As a result of our review, we would like to offer the following comments:

- 1. Construction activities are planned within existing drain easement on the site. A drain use permit will be required. However, the permit application can be submitted once the design is finalized.
- 2. The next plan submittal should consist of a complete plan set and include all of the requirements noted in the rules of this office.
- 3. The plans should be signed and sealed by a registered, professional engineer.
- 4. The Huron Center Commercial and Office Park drain easements including the on-site pond that will receive the stormwater runoff must be depicted on the plans.
- 5. The engineer's certificate of outlet, accompanied by corresponding calculations and documentation, should be submitted to our office for review.
- 6. The infiltration testing report, signed and sealed by a licensed geotechnical engineer, should be submitted to our office for review.
- 7. A storm water narrative should be prepared and included in the plan set.

Mr. Steve Teitsma, P.E. Progressive AE EMU Golf Training Facility WCWRC Project No. 7600 Page 2 of 2

- 8. A storage volume chart for the on-site basin should be included in the plan set. In addition, calculations showing the current (existing conditions) storage elevation and the proposed (post construction) storage elevation must be provided.
- 9. As discussed during the pre-application meeting, we require that the first flush volume for the proposed new development area be detained on-site. In addition, since the soils at this site do not meet the minimum design requirements for infiltration, a penalty will be assessed that will require additional on-site detention. The penalty is 20% of the calculated 100-year storm volume as determined on Worksheet W13. At a minimum, Worksheets W1 through W3, W5, W7 through W10 and W13 should be included with the next submittal.
- 10. Please see the attached invoice for the current fees and remit these fees upon receipt.

At your convenience, please send us a complete set of revised plans and the additional information requested above so that we may continue our review. If you have any questions, please contact our office.

Sincerely,

Theresa M. Marsik, P.E.

Stormwater Engineer

(permit\EMU Golf Training Facility rev1)

Theren M. Marik

cc: Jason Iacoangeli, Ypsilanti Township Planning Director Belinda Kingsley, Ypsilanti Township Planning & Zoning Coordinator Michael Radzik, Ypsilanti Township Office of Community Standards Doug Winters, McLain and Winters Elliot Smith, Township Engineer (OHM)

Charter Township of Ypsilanti Office of Community Standards 7200 S. Huron Drive, Ypsilanti, MI 48197 Phone: (734) 485-3943 Website: https://ytown.org

SITE PLAN REVIEW **APPLICATION**

I. APPLICATION/DEVELOPMENT TYPE Development:	Angliantian				
Development.	Application:				
☐ Subdivision ☐ Multi-family/Condominium ☐ Site Condominium ☐ Planned Development	 □ Administrative Site Plan Review □ Sketch Site Plan Review □ Full Site Plan Review □ Revisions to approved plan 				
☐ Non-residential	☐ Tentative Preliminary Plat ☐ Final Preliminary Plat ☐ Final Plat Process ☐ Stage I (for Planned Development) ☐ Stage II (for Planned Development)				
II. PROJECT LOCATION					
	ity: Ypsilanli State: MI Zip: 48197				
Parcel ID #: K-11- 37-420-004 Zoning RM-2 (multila					
Lot Number: Subdivision:					
Property dimensions: see drawings Acreage: 137.97 acres					
Name of project/Proposed development: EMU Golf Training Facility at Ea	gle Crest				
Legal description of Property:					
CAA AIIACHAA	niane				
300 attached	piano				
Describe Proposed Project (including buildings/ structures/#	units):				
Addition to existing Club house and new performance tr	aining center building for use by the EMU Golf Team				
III. APPLICANT INFORMATION					
Applicant: Rebert Dennic, Eastern Michigan University, Scott Storra	Phone: 734-487-1200				
Address: 875 Ann Street, 204 Pierce Hall Cit	y: Ypsilanti State: MI Zip: 48197				
Fax: Email: densical Ss lorror @	enich.eou				
Property owner (if different than applicant):	Phone:				
Address: C	ty: State: Zip:				
Fax: Email:					
Engineer: Steve Teitsma, Progressive AE	Phone:				
Address: 1811 4 Mile Road, NE Cit	y: Grand Rapids State: MI Zip: 49525				
Fax: Email: teitsmas@progressiveae.com					

Charter Township of Ypsilanti Office of Community Standards

7200 S. Huron Drive, Ypsilanti, MI 48197 Phone: (734) 485-3943

Phone: (734) 485-3943 Website: https://ytown.org

SITE PLAN REVIEW APPLICATION

VI. SCHEDULE OF FEES

		Preliminary Site Plan Review
	Non-refundable fee	Refundable deposit
Full		Less than one (1) acre: \$2,000
	\$500	One (1) acre to five acres: \$4,000
		Over five (5) acres to ten (10) acres: \$5,500
		Greater than ten (10) acres: \$5,500 + \$50 per acre over ten (10) acres
Sketch	\$500	Less than one (1) acre: \$1,500
		One (1) acre to five acres: \$2,000
Skettii		Over five (5) acres to ten (10) acres: \$2,500
		Greater than ten (10) acres: 25,500 + \$50 per acre over ten (10) acres
	\$100	Less than one (1) acre: \$1,000
Administrative		One (1) acre to five acres: \$1,200
Perminant enve		Over five (5) acres to ten (10) acres: \$1,500
		Greater than ten (10) acres: \$1,500 + \$50 per acre over ten (10) acres
Planned Development Stage	\$1,500 + \$20 per acre	Less than one (1) acre: \$3,000
		One (1) acre to five acres: \$4,000
I and Rezoning		Over five (5) acres to ten (10) acres: \$5,500
i and nezoning		Greater than ten (10) acres: \$5,500 + \$50 per acre over ten (10) acres
		Final Site Plan Review
	Non-refundable fee	Refundable deposit
		Less than one (1) acre: \$3,000
Full	\$500	One (1) acre to five acres: \$4,000
Tull		Over five (5) acres to ten (10) acres: \$5,500
		Greater than ten (10) acres: \$5,500 + \$50 per acre over ten (10) acres
Sketch \$500	\$500	Less than one (1) acre: \$1,500
		One (1) acre to five acres: \$2,000
		Over five (5) acres to ten (10) acres: \$2,500
		Greater than ten (10) acres: \$2,500 + \$50 per acre over ten (10) acres
Administrative \$100		Less than one (1) acre: \$1,000
	\$100	One (1) acre to five acres: \$1,200
		Over five (5) acres to ten (10) acres: \$1,500
		Greater than ten (10) acres: \$1,500 + \$50 per acre over ten (10) acres
Planned	\$1,500 + \$20 per acre	Less than one (1) acre: \$3,000
Development Stage		One (1) acre to five acres: \$4,000
I and Rezoning		Over five (5) acres to ten (10) acres: \$5,500
Tona Neconnig		Greater than ten (10) acres: \$5,500 + \$50 per acre over ten (10) acres

s 4500	FEE	TOTAL
--------	-----	-------

V. APPVICANT/SIGNATURE

Applicant Signature

Scott Storres
Robert Densic

Print Name

6-11-2021

Date

Charter Township of Ypsilanti Office of Community Standards 7200 S. Huron Drive, Ypsilanti, MI 48197 Phone: (734) 485-3943 Website: https://ytown.org

SITE PLAN REVIEW **APPLICATION**

Site Plan Re	view applications
The application is filled out in its entirety and includes the signature of the applicant and, if different than the applicant, the property owner. Fees Check made out to Ypsilanti Township with appropriate fees. Please note: The same preliminary site plan review fee will be charged for each subsequent submittal Fees paid separately to Ypsilanti Community Utilities Authority Fees paid separately to Washtenaw County Road Commission and Water Resources Commissioner's Office Additional Documents: Woodland Protection application or the No Tree Affidavit, if applicable Traffic Impact Questionnaire Appropriate application and plans submitted to the Washtenaw County Road Commission and Water Resources Commission and Water Resources Commissioner's Office	One (1) signed and sealed copies

by Steven D. Teitsma using a Digital Signature and date. Printed copies of this document are not

This item has been electronically signed and sealed

considered signed and sealed and the signature must be verified on any electronic copies.



CALL 811 NOTE:

CONTRACTOR TO CONTACT 811 SERVICE AT LEAST 3 WORKING

DAYS PRIOR TO CONSTRUCTION, TO CONFIRM LOCATION OF EXISTING UTILITIES. DIAL 811.

TAX DESCRIPTION

Know what's below. Call before you dig.

COM AT THE W 1/4 OF SEC 21; TH N 01-31-20 W 367.30 FT ALONG W LINE OF SAID SEC 21; TH N 88-42-40 E 490.32 FT; TH ALONG C/L OF WHITTAKER ROAD, N 01-04-40 E 2308.39 FT TO A POINT ON S LINE OF FRENCH CLAIM 681, T3S-R7E; TH N 08-19-20 E 1216.80 FT; TH N 72-14-30 E 66.80 FT; TH N 08-19-20 E 281.64 FT ALONG E R.O.W. LINE OF WHITTAKER ROAD; TH N 05-16-30 E 1324.29 FT TO POB. TH N 05-16-30 E 451.52 FT; TH S 84-35-15 E 61.96 FT; TH N 10-57-00 E 475.80 FT; TH S 85-31-49 E 36.26 FT; THENCE ALONG A CURVE TO THE RIGHT, SAID CURVE HAVING A RADIUS OF 403.00 FT, A CENTRAL ANGLE OF 84-31-13, A CHORD WHICH BEARS N 60-07-26 E, A DISTANCE OF 594.49 FT; TH S 78-10-43 E 439.32 FT; THENCE ALONG A CURVE TO THE LEFT, SAID CURVE HAVING A RADIUS OF 335 FT, A CENTRAL ANGLE OF 107-59-51, A CHORD WHICH BEARS N 52-29-45 E, A DISTANCE OF 631.45 FT; TH DUE NORTH 110.64 FT; TH N 88-04-41 E 279.09 FT; TH S 04-46-50 E 338.79 FT; TH S 65-25-50 E 423.55 FT; TH S 54-27-10 E 216.49 FT; TH S 51-30-10 E 38.55 FT; TH S 74-22-10 E 220.11 FT; TH S 69-14-50 E 145.51 FT; TH S 72-17-10 E 77.90 FT; TH S 53-01- 50 E 180.05 FT; TH S 70-47-30 E 229.75 FT; TH S 75-15-30 E 163.57 FT; TH N 89-23-00 E 211.28 FT; TH S 84-53-52 E 154.57 FT; TH S 03-15-51 W 263.43 FT; TH S 62-08-25 W 79.13 FT; TH S

24-42-39 W 621.95 FT; TH S 68-11-55 W 107.70 FT; TH DUE W 155 FT; TH S 70-01-01 W

175.57 FT; TH S 84-56-28 W 306.19 FT; TH S 57-54-57 W 545.17 FT; TH S 75-06-30 W 492.24 FT; TH S 36-54-50 W 245.46 FT; TH S 02-52-00 W 215.19 FT; TH S 72-14-30 W 593.95 FT; TH N 35-27-29 W 246.84; TH N 66-07-29 W 450.32 FT; TH N 01-10-52 W 815.06 FT; TH N 21-57-38 W 308.36 FT; THENCE ALONG A CURVE TO THE RIGHT, RADIUS OF 243 FT, CENTRAL ANGLE OF 62-11-42, A CHORD WHICH BEARS S 86-32-49 W, A DISTANCE OF 263.78 FT; THENCE ALONG A CURVE TO THE LEFT, RADIUS OF 256.82 FT, CENTRAL ANGLE 22-22-12, A CHORD WHICH BEARS N 73-34-50 W A DISTANCE OF 100.27 FT TO POB. CONTAINING 143.96 ACRES +/-. YPSILANTI TOWNSHIP, WASHTENAW COUNTY. [REVISED 08/04/2005] EXCEPTING THEREFROM THE FOLLOWING PARCEL: COM AT W 1/4 COR OF SEC 21, YPSILANTI TOWNSHIP; TH N 01-31-20 W 367.30 FT ALONG W LINE OF SEC 21; TH N 88-42-40 E 490.32 FT; TH ALONG C/L OF WHITTAKER ROAD N 01-04-40 E 2308.39 FT TO A POINT ON S LINE OF FRENCH CLAIM 681, TH N 08-19-20 E 1216.80 FT; TH N 72-14-30 E 66.80 FT; TH N 08-19-20 E 281.64 FT ALONG THE EAST R.O.W. LINE OF WHITTAKER ROAD; TH N 05-16-30 E 1410.29 FT; TH ALONG THE NRLY R.O.W. LINE OF AN 86 FT WIDE EASEMENT ON A 1410.29 F1; TH ALONG THE NRLY R.O.W. LINE OF AN 86 F1 WIDE EASEMENT ON A CURVE TO THE RIGHT, RADIUS 343, CENTRAL ANGLE 22-22-11, CHORD BEARING S 73-32-25 E; A DISTANCE OF 133.93 FT; TH ALONG A CURVE TO THE LEFT, RADIUS OF 157 FT; CENTRAL ANGLE OF 62-11-44, CHORD BEARING N 86-32-50 E A DISTANCE OF 170.43 FT; TH S 34-33-02 E 10.0 FT; TH ALONG A CURV TO THE LEFT, RADIUS 167 FT, CENTRAL ANGLE 27-43-03, WITH A CHORD BEARDING N 41-35-27 E 80.79 FT; TH N 27-43-55 E 200 FT; TH ALONG AN ARC OF A CURVE TO THE RIGHT, RADIUS 783 FT, CENTRAL ANGLE 18-54-14, CHORD BEARING N 37-10-56 E 258.34 FT TO POB. TH ALONG A CURVE TO THE RIGHT, SAID CURVE HAVING A RADIUS OF 782.0 FT, A CENTRAL ANGLE OF 48 45 24 A CHORD WHICH BEARS N 71 00 47 E A DISTANCE OF

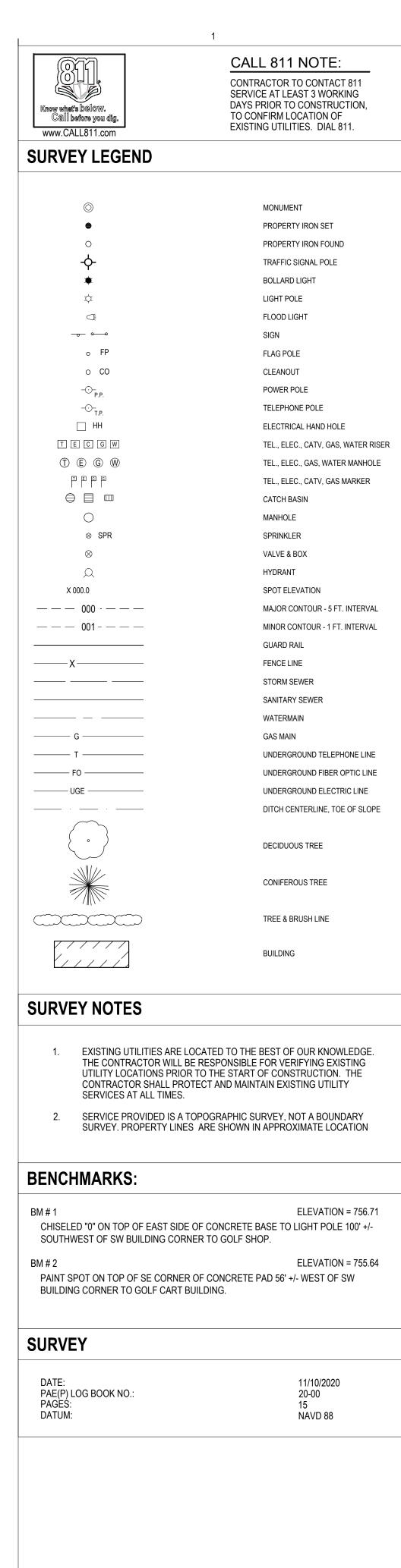
ALONG A CURVE TO THE RIGHT, SAID CURVE HAVING A RADIUS OF 782.0 FT, A CENTRAL ANGLE OF 48-45-24, A CHORD WHICH BEARS N 71-00-47 E A DISTANCE OF 665.45FT; TH S 15-56-43 E 232.38 FT; TH S 28-56-23 E 553.81 FT; TH S 69-19-32 W 566.48 FT; TH N 41-12-14 W 391.63 FT; TH N 20-55-41 W 431.90 FT TO POB. CONTAINING 11.99 ACRES, BEING PART OF FRENCH CLAIM 680 AND 681, T3S-R7E. (REVISED 08/04/2005) NET ACREAGE: 131.97

PARCEL NO. K-11-37-420-004 PROPERTY ADDRESS: 1201 S HURON STREET

ZONING NOTES

ZONE DISTRICT: RM-2 (MULTIPLE FAMILY RESIDENTIAL DISTRICT)
ADJACENT ZONING: RM-2, B-3 AND IRO
PARCEL SIZE: 131.97 ACRES

EASTERN MICHIGAN UNIVERSITY ATTN. ROBERT DENSIC 857 ANN ST. YPSILANTI, MICHIGAN 48197



authenticity of any digital or electronic seal or ignature has not been validated in this manner. ISSUANCE

CREST

EAGLE

04/14/2022

SITE PLAN RESUBMITTAL

REVISIONS NO. DATE DESCRIPTION

FILE NUMBER DRAWN BY CHECKED BY

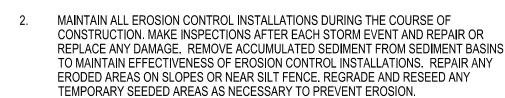
TOPOGRAPHIC

This item has been electronically signed and sealed by Steven D. Teitsma using a Digital Signature and date. Printed copies of this document are not

considered signed and sealed and the signature must be verified on any electronic copies.

EROSION CONTROL NOTES

INSTALL EROSION CONTROL MEASURES AT THE LIMITS OF EARTHWORK PRIOR TO THE START OF ANY EARTHWORK OPERATIONS. ALL OTHER EROSION CONTROL MEASURES SHALL BE INSTALLED IN CONJUNCTION WITH THE CONSTRUCTION SCHEDULE AND SEQUENCE AND SHALL BE INSTALLED IN STRICT ACCORDANCE WITH THE PLANS AND SPECIFICATIONS.



THE EROSION CONTROL MEASURES INDICATED ON THIS PLAN ARE BASED ON "THE MICHIGAN SOIL EROSION & SEDIMENTATION CONTROL GUIDEBOOK". THE SOIL EROSION AND SEDIMENTATION CONTROLS SHALL BE INSTALLED AND MAINTAINED PER PLANS AND SPECIFICATIONS.

KEEP PUBLIC ROADWAYS CLEAR OF ACCUMULATED SEDIMENT. SEDIMENTS SHALL BE REMOVED IMMEDIATELY UPON ENTERING PUBLIC ROADWAYS AND SHALL BE RETURNED TO THE LIKELY POINT OF ORIGIN. SEDIMENTS SHALL NOT BE FLUSHED OR

SILTSACK MANUFACTURED BY CSI GEOTURF OR HANES GEO PRODUCTS OR APPROVED EQUAL SHALL BE USED FOR STORM INLET PROTECTION ITEM S58 (SEE SESC KEYING SYSTEM LEGEND).

CONTRACTOR SHALL INSTALL AND MAINTAIN SILT FENCE AROUND ALL SUBSOIL SPOIL AND TOPSOIL STOCKPILE AREAS. ALL SOIL PILES SHALL BE SEEDED WITH APPROVED SEED MIXTURES AND BE LOCATED AWAY FROM ANY DOWNSLOPE STREET, DRIVEWAY, DITCH OR DRAINAGE WAY

REMOVE TEMPORARY CONTROL MEASURES AS FOLLOWS:

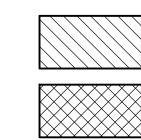
PAVEMENT AREAS - MAINTAIN IN SERVICE UNTIL PREPARATION FOR PLACEMENT OF BITUMINOUS LEVELING COURSES LAWN AREAS - REMOVE AFTER LAWN IS WELL ESTABLISHED AND ROOTED

- SILT FENCE SHALL BE INSPECTED AND REPAIRED ONCE A WEEK AND AFTER EVERY RAIN. SEDIMENT SHALL BE REMOVED IF DEPOSITS REACH HALF THE FENCE HEIGHT.
- CONTRACTOR WILL BE RESPONSIBLE FOR ALL TEMPORARY SOIL EROSION. OWNER WILL BE RESPONSIBLE FOR PERMANENT SOIL EROSION CONTROL.
- 10. DUST CONTROL SHALL BE PROVIDED BY MEANS OF WATER DISTRIBUTION ON A REGULAR BASIS OVER AREAS THAT COULD POTENTIALLY PRODUCE DUST CONDITIONS.




CALL 811 NOTE: CONTRACTOR TO CONTACT 811 SERVICE AT LEAST 3 WORKING DAYS PRIOR TO CONSTRUCTION, TO CONFIRM LOCATION OF EXISTING UTILITIES. DIAL 811.

DEMOLITION LEGEND



BITUMINOUS PAVEMENT



· / / · / · / · ABANDON UTILITY · X X · X X · X · REMOVE UTILITY LINE

ALL ITEMS IN BOLD TO BE REMOVED UNLESS OTHERWISE NOTED.

SITE CLEARING AND DEMOLITION NOTES

THE CONTRACTOR SHALL BE RESPONSIBLE FOR VISITING THE SITE AND

NO REMOVAL, DEMOLITION, CLEARING OR TOPSOIL REMOVAL SHALL OCCUR ON SITE UNTIL THE SESC AND STORMWATER PERMITS HAVE BEEN ISSUED AND THE CONTRACTOR HAS VERIFIED AND STAKED THE LIMITS OF REMOVAL IN THE FIELD. NOTIFY SITE CONSULTANT OF THE START OF CONSTRUCTION AND DATE WHEN THE LIMITS LINE WILL BE ESTABLISHED FOR REVIEW AND APPROVAL.

OR REINSTALLED ON SITE AS NOTED.

ALLOWED ON SITE.

SIDEWALK STEPS AND OTHER EXISTING SITE FEATURES AS INDICATED ON THE DRAWINGS. ALSO, REMOVE ALL DEBRIS FROM WITHIN CONSTRUCTION LIMITS ON SITE. ALL DEMOLITION MATERIALS SHALL BE REMOVED FROM THE SITE AND, UNLESS OTHERWISE NOTED, DISPOSED OF IN A MANNER ACCEPTABLE TO LOCAL JURISDICTION HAVING AUTHORITY.

DEMOLITION REMOVAL AND HAULING OF MATERIALS.

THE CONTRACTOR IS RESPONSIBLE TO OBTAIN ALL PERMITS AND FEES FOR THIS

CONTRACTOR WILL BE RESPONSIBLE FOR VERIFYING EXISTING UTILITY PROTECT AND MAINTAIN EXISTING UTILITY SERVICES AT ALL TIMES.

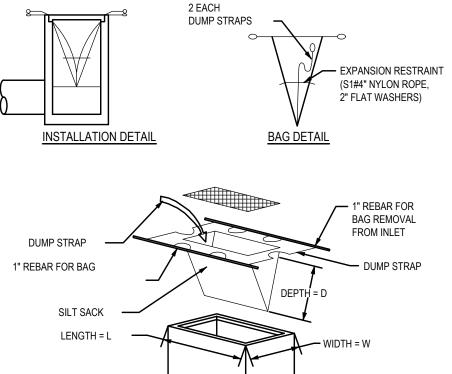
OF THE CONTRACTOR AND REMOVED OFFSITE.

12. CONTRACTOR TO CALL 811 AT LEAST 3 WORKING DAYS PRIOR TO CONSTRUCTION, TO CONFIRM LOCATION OF EXISTING UTILITIES.

13. CONTRACTOR MUST RESTORE AND REPAIR ANY EXISTING CONDITIONS

14. ANY AREA DISTURBED BY CONSTRUCTION TO BE RESTORED TO CONDITION EQUAL TO OR BETTER THAN BEFORE CONSTRUCTION BEGAN. PATCH PAVEMENT IN-KIND IF REQUIRED.

16. ALL GROUND AREAS DISTURBED BY CONSTRUCTION TO BE TOPSOILED AND SEEDED PER THE SITE LANDSCAPE PLAN UNLESS SHOWN OTHERWISE ON PLANS.



 GEOTEXTILE SEDIMENT CONTROL FABRIC - MIRAFI CONTROL FABRIC 100X OR APPROVED EQUAL. TOE-IN SEDIMENT CONTROL FABRIC AND COMPACT WOOD STAKE SET FENCE W/ NO CLEARANCE AT GRADE クノSTEVEN DIRK `・ FACTORY PREASSEMBLED SILT FENCE SYSTEMS MAY BE INSTALLED IN PLACE OF THE TEITSMA FIELD ASSEMBLED SILT FENCE DETAILED AFTER APPROVAL BY ENGINEER. SILT FENCE DETAIL

FILE NUMBER PROFESSIONAL DRAWN BY CHECKED BY

thenticity of any digital or electronic seal or

ISSUANCE

04/14/2022

REVISIONS

SITE PLAN RESUBMITTAL

NO. DATE DESCRIPTION

SITE DEMOLITION AND SESC PLAN by Steven D. Teitsma using a Digital Signature and date. Printed copies of this document are not considered signed and sealed and the signature

This item has been electronically signed and sealed

must be verified on any electronic copies.

SITE DEMOLITION AND SESC PLAN

CONCRETE REMOVAL

REMOVE ITEM

BECOMING FAMILIAR WITH THE DEMOLITION AND CLEARING REQUIREMENTS.

3. ALL MATERIALS NOTED TO BE SALVAGED SHALL BE TURNED OVER TO THE OWNER

4. NO BURNING OR BURYING OF CLEARED OR DEMOLITION MATERIAL SHALL BE

REMOVE ALL STRUCTURES, FOUNDATIONS, BITUMINOUS PAVEMENT, CONCRETE

6. THE CONTRACTOR SHALL BE LICENSED BY THE STATE OF MICHIGAN FOR

EXISTING UTILITIES ARE LOCATED TO THE BEST OF OUR KNOWLEDGE. THE

LOCATIONS PRIOR TO THE START OF CONSTRUCTION. THE CONTRACTOR SHALL ALL EXCESS OR UNSUITABLE TOPSOIL OR SUBSOIL TO BECOME THE PROPERTY

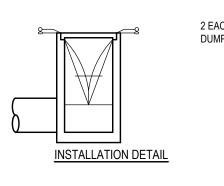
10. PROTECT EXISTING TREES UNLESS OTHERWISE NOTED. NO PARKING OR

STORAGE OF MATERIALS WITHIN TREE ROOT ZONE. PLACE TREE PROTECTION

11. TREE PROTECTION FENCE - ORANGE SAFETY FENCE AROUND TREES SUPPORTED BY STEEL T-BAR FENCE POSTS. ZIP TIE FABRIC TO POSTS. INSTALL PRIOR TO ANY CONSTRUCTION ACTIVITY AND MAINTAIN DURING ENTIRE CONSTRUCTION PERIOD.

DISTURBED BY CONSTRUCTION.

15. SAWCUT FULL DEPTH ALL EDGES OF PAVEMENT TO BE REMOVED.



SILT SACK DETAIL

EXISTING GRADE W/ UNDISTURBED VEGETATION



CALL 811 NOTE: CONTRACTOR TO CONTACT 811 SERVICE AT LEAST 3 WORKING DAYS PRIOR TO CONSTRUCTION, TO CONFIRM LOCATION OF EXISTING UTILITIES. DIAL 811.

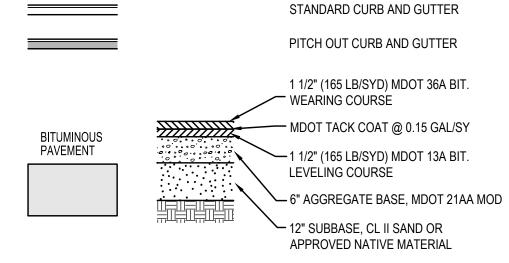
GENERAL SITE LAYOUT NOTES

- 1. ALL WORKMANSHIP AND MATERIALS SHALL BE ACCORDING TO THE CURRENT MICHIGAN DEPARTMENT OF TRANSPORTATION (M.D.O.T) STANDARD SPECIFICATIONS FOR CONSTRUCTION.
- 2. CONTACT "MISS DIG" TOLL FREE AT 1-800-482-7171 THREE (3) DAYS PRIOR TO THE START OF CONSTRUCTION, EXCLUDING SATURDAYS, SUNDAYS, AND HOLIDAYS.
- 3. NO DIMENSION MAY BE SCALED. REFER UNCLEAR ITEMS TO THE ENGINEER FOR INTERPRETATION.
- 4. DIMENSIONS SHOWN ARE TO FACE OF CURB UNLESS OTHERWISE NOTED AS B-B (BACK TO BACK) OR E-E (EDGE OF METAL TO EDGE OF METAL).
- CONTRACTOR TO PAINT STRIPE ALL PARKING SPACES SHOWN. PAINT COLOR TO BE YELLOW.
- 6. UPON REQUEST, ELECTRONIC INFORMATION WILL BE PROVIDED FOR SITE LAYOUT PURPOSES. CONTRACTOR SHALL REQUEST ALL INFORMATION IN WRITING THROUGH PROGRESSIVE AE. LAYOUT OF ALL NEW
- 7. ALL CONCRETE JOINTS SHALL BE TOOLED PER SPECIFICATIONS.

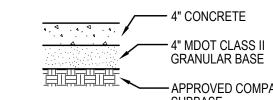
CONSTRUCTION SHALL BE DONE BY A LICENSED SURVEYOR.


- 8. CONTRACTOR MUST RESTORE AND REPAIR ANY EXISTING CONDITIONS DISTURBED BY CONSTRUCTION. THIS IS TO INCLUDE BURIED UTILITIES, LIGHTING, LANDSCAPING, SPRINKLING, ETC.
- 9. ANY AREA DISTURBED BY CONSTRUCTION TO BE RESTORED TO CONDITION EQUAL TO OR BETTER THAN BEFORE CONSTRUCTION BEGAN.

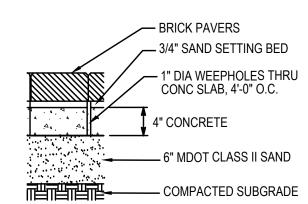
PAVEMENT LEGEND











ZONING NOTES

ZONE DISTRICT: RM-2 (MULTIPLE FAMILY RESIDENTIAL DISTRICT) ADJACENT ZONING: RM-2, B-3 AND IRO PARCEL SIZE: 131.97 ACRES

SETBACKS NOT SHOWN DUE TO LOCATION OF DEVELOPMENT IN CENTER OF THE PROPERTY

EXISTING PARKING SPACES: 157 SPACES

TOTAL PARKING PROVIDED: (9'X18') PARKING = 147 ÀDA PÁRKING = 8 TOTAL PARKING = 155 SPACES

TRAINING F EASTERN M

CREST

other than the sealing professional identified in the document, you must contact the sealing the document. The sealing professional disclaims the seal and signature and shall not be liable for any liability associated with it where the authenticity of any digital or electronic seal or

ISSUANCE SITE PLAN RESUBMITTAL 04/14/2022

signature has not been validated in this manner.

REVISIONS NO. DATE DESCRIPTION

FILE NUMBER DRAWN BY

considered signed and sealed and the signature

CHECKED BY

This item has been electronically signed and sealed by Steven D. Teitsma using a Digital Signature and date. Printed copies of this document are not

must be verified on any electronic copies.

FLOW ARROW

TOP OF CURB

TOP OF WALL

GUTTER PAN

HIGH POINT

LOW POINT

LANDING

RAMP

FINISH FLOOR ELEVATION

EXISTING ELEVATION

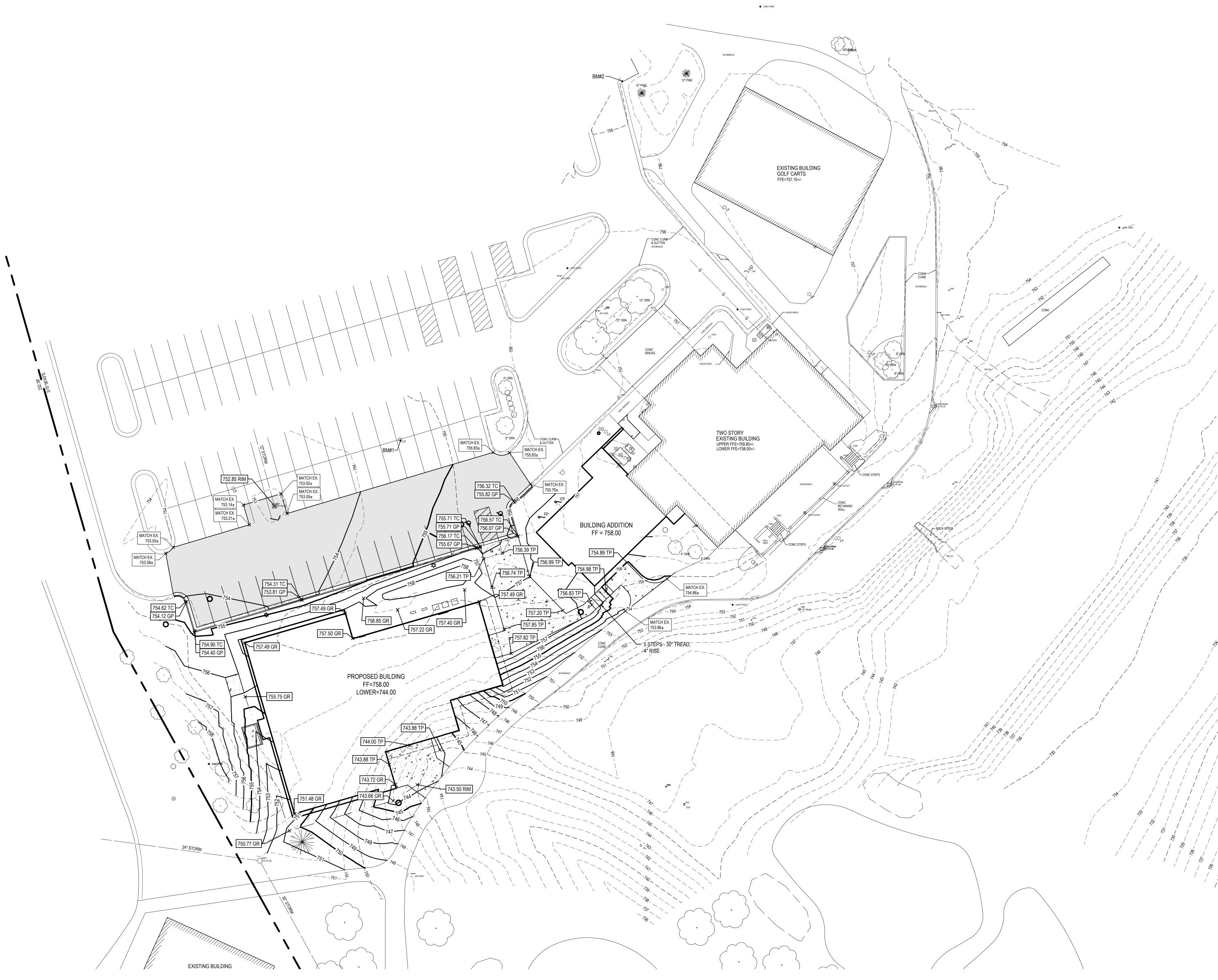
GROUND

BOTTOM OF WALL

TOP OF PAVEMENT

SITE GRADING This item has been electronically signed and sealed by Steven D. Teitsma using a Digital Signature and date. Printed copies of this document are not considered signed and sealed and the signature

must be verified on any electronic copies.

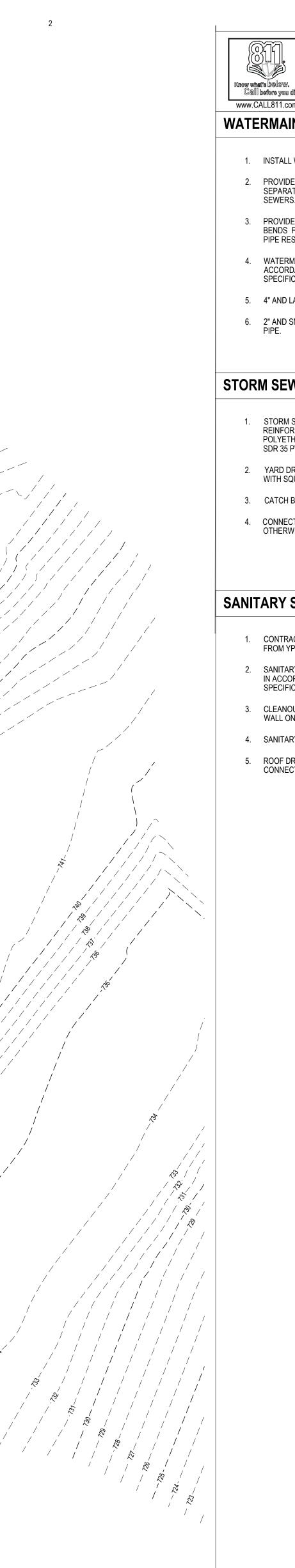


CHECKED BY

by Steven D. Teitsma using a Digital Signature and date. Printed copies of this document are not considered signed and sealed and the signature

This item has been electronically signed and sealed

must be verified on any electronic copies.



EXISTING BUILDING

GOLF CARTS FFE=757.10+/-

CONNECT ELECTRIC TO — EXISTING TRANSFORMER

BUILDING ADDITION

FF = 758.00

60 LF OF 8" SAN -SWR @ 0.40%

WATER SERVICE TO RESTROOM BUILDING BEHIND 18TH TEE BOX

80 LF OF 4" SAN ¬ LAT @ 1.00%

SAN MH-B (4' DIA) -

WATER SERVICE ~

WATER SERVICE -

RIM = 755.65

8" IE = 745.49

PROPOSED BUILDING

FF=758.00

LOWER=744.00

SERVICE

COORDINATE WITH UTILITY COMPANY

RIM=755.00 \ 15" (NE) IE=742.77

15" (SE) IE=742.77

89 LF OF 8" SAN 🖜

SWR @ 0.40%

RIM = 753.82 (PER PLAN) 10" (W) IE = 744.44 (PER PLAN) 8" (E) IE = 744.64 (PER PLAN) CORE AND BOOT 8" SAN

AT IE 744.61

CONNECT TO EX.

15" (SW) IE=743.51

6" (SE) IE=743.61

CONNECT TO EX

8" WATERMAIN

CONNECT TO EX. -

MANHOLE [\]RIM=751.66 ==741.50 (NW) IE=741.50 12" (E) IE=741.50 30" (SE) IE=740.50 EX TRANSFORMER

CATCH BASIN

RIM=752.85

EX FIRE PROTECTION

NEW WATER SERVICE

MECHANICAL\ **EQUIPMENT**

EXISTING BUILDING UPPER FFE=769.80+/-LOWER FFE=758.00+/-

RIM = 757.10 (PER PLAN) 8" (W) IE = 746.03 (PER PLAN)

AT IE 746.03

4" (E) IE = 746.13 (PER PLAN)

CÒRE AND BÒOT 8" SÁN /

Know what's below. Call before you dig. www.CALL811.com WATERMAIN NOTES

- 1. INSTALL WATERMAIN WITH MINIMUM 5.5' OF COVER TO TOP OF PIPE.
- 2. PROVIDE A MINIMUM 18" OF VERTICAL SEPARATION AND 10' OF HORIZONTAL SEPARATION BETWEEN WATERMAIN AND ALL SANITARY AND STORM
- 3. PROVIDE APPROVED MECHANICAL RESTRAINED JOINTS AT ALL WATERMAIN BENDS FOR A MINIMUM DISTANCE FROM THE FITTING AS SHOWN IN THE PIPE RESTRANT TABLE.

CALL 811 NOTE:

CONTRACTOR TO CONTACT 811 SERVICE AT LEAST 3 WORKING DAYS PRIOR TO CONSTRUCTION,

TO CONFIRM LOCATION OF EXISTING UTILITIES. DIAL 811.

- 4. WATERMAIN MATERIAL AND CONSTRUCTION SHALL BE PERFORMED IN ACCORDANCE WITH YPSILANTI COMMUNITY UTILITY AUTHORITY (YCUA) SPECIFICATIONS.
- 5. 4" AND LARGER WATERMAIN PIPE SHALL BE DUCTILE IRON PIPE.
- 6. 2" AND SMALLER DOMESTIC WATER SERVICE SHALL BE TYPE K COPPER PIPE.

STORM SEWER NOTES

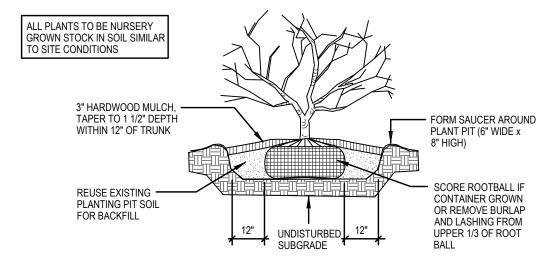
- 1. STORM SEWER PIPE 12" DIA. OR LARGER SHALL BE ASTM C-76 CL IV REINFORCED CONCRETE PIPE OR ASTM F2306, HIGH DENSITY POLYETHIALENE PIPE. STORM SEWER PIPE SMALLER THAN 12" SHALL BE
- YARD DRAINS (YD) TO BE 12" SQUARE DRAINTECH CATCH BASIN BY NDS WITH SQUARE POLYPROPYLENE GRATE OR APPROVED EQUAL.
- 3. CATCH BASINS (CB) TO BE 4' DIA. UNLESS NOTED OTHERWISE.
- 4. CONNECT ALL ROOF DRAINS TO PROVIDED STORM SEWER UNLESS OTHERWISE NOTED.

SANITARY SEWER NOTES

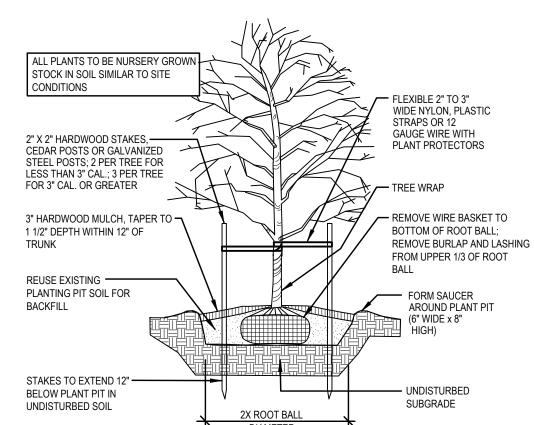
- CONTRACTOR SHALL OBTAIN PERMIT TO CONNECT TO SANITARY SYSTEM FROM YPSILANTI COMMUNITY UTILITY AUTHORITY.
- SANITARY SEWER MATERIAL AND CONSTRUCTION SHALL BE PERFORMED IN ACCORDANCE WITH YPSILANTI COMMUNITY UTILITY AUTHORITY (YCUA) SPECIFICATIONS.
- CLEANOUTS TO BE PROVIDED WITHIN 5 FEET OF THE BUILDING EXTERIOR WALL ON ALL LATERALS EXITING THE BUILDING.
- 4. SANITARY SEWER LATERALS WITHIN SITE SHALL BE (ASTM D-3034) SDR 26.
- 5. ROOF DRAINS, FOUNDATION DRAINS, AND OTHER CLEAN WATER CONNECTIONS TO THE SANITARY SEWER ARE PROHIBITED.

LANDSCAPE PLAN





SHRUB PLANTING DETAIL / NOT TO SCALE



DECIDUOUS TREE PLANTING DETAIL

GENERAL LANDSCAPE NOTES

PLANT MATERIAL LEGEND

1. CONTRACTOR RESPONSIBLE FOR UNDERSTANDING PROJECT CONDITIONS AND VERIFYING PLANT QUANTITIES. NOTIFY LANDSCAPE ARCHITECT OF ANY PLAN DISCREPANCIES.

EXISTING EVERGREEN TREE

EXISTING DECIDUOUS TREE

2. PLANT LOCATIONS TO BE STAKED IN THE FIELD FOR REVIEW AND APPROVAL BY LANDSCAPE ARCHITECT AND OWNER.CONTRACTOR WILL BE RESPONSIBLE FOR VERIFYING ALL EXISTING UNDERGROUND UTILITIES. CONTACT THE APPROPRIATE UTILITY COMPANY FOR FIELD STAKING ALL

LAWN SEED MIX - FAST GROWING SEED MIX BY DEBRUYN SEED

SEED (50% PERENNIAL RYEGRASS 20% KENTUCKY BLUEGRASS 15%

TURF-TYPE TALL FESCUE 15% ANNUAL RYEGRASS)

- 3. ALL AREAS DISTURBED BY CONSTRUCTION TO BE TOPSOILED AND SEEDED UNLESS SHOWN OTHERWISE ON PLANS
- 4. CONTRACTOR TO CONTACT MISS DIG AT PHONE NUMBER 811 AT LEAST 3 WORKING DAYS PRIOR TO CONSTRUCTION, TO CONFIRM LOCATION OF EXISTING UTILITIES.
- 5. CONTRACTOR TO COORDINATE PLANTING SCHEDULE WITH IRRIGATION CONTRACTOR.
- 6. NOTIFY LANDSCAPE ARCHITECT IF AREAS OF POOR DRAINAGE OR OTHER UNUSUAL SUB-GRADE CONDITIONS ARE ENCOUNTERED DURING EXCAVATION FOR PLANTING PITS.
- 7. SHRUB PLANTING BEDS AND TREE SAUCERS TO RECEIVE 3" SHREDDED HARDWOOD MULCH, PERENNIAL BEDS TO RECEIVE 2" DEPTH MULCH AND GROUND COVER AREAS TO RECEIVE 1" DEPTH MULCH.
- 8. ALL SHRUB BEDS TO HAVE ALUMINUM EDGING AND WEED BARRIER FABRIC (SEE SPECIFICATIONS).
- 9. PLANTING MIXTURE FOR PERENNIALS SHALL BE SIX INCH DEPTH OF FOUR PARTS BY VOLUME OF TOPSOIL TO ONE PART OF SPHAGNUM PEAT MOSS.
- 10. CONTRACTOR SHALL PROVIDE SPECIFIED SHRUBS, GROUND COVERS AND OTHER PLANT MATERIALS THAT COMPLY WITH ALL RECOMMENDATIONS AND REQUIREMENTS OF ANSI Z60.1 "AMERICAN STANDARD FOR NURSERY STOCK". PLANT MATERIAL SHALL BE HEALTHY, VIGOROUS STOCK, GROWN WITH GOOD HORTICULTURAL PRACTICE AND INSTALLED IN ACCORDANCE WITH METHODS ESTABLISHED BY THE AMERICAN ASSOCIATION OF NURSERYMEN.
- 11. NOTIFY LANDSCAPE ARCHITECT AND OWNER (3 DAYS MIN. NOTICE) TO INSPECT AND TAG PLANT MATERIAL IN THE NURSERY PRIOR TO JOBSITE DELIVERY AND INSTALLATION.

LANDSCAPE REQUIREMENTS

LANDSCAPE AND OPEN SPACE REQUIREMENTS: GENERAL: 1 TREE PER 1000 SF OF LAWN AREA AND I SHRUB PER 500 SF OF LAWN AREA

•• REQURIED: 7,414 SF -7 TREES, 15 SHRUBS •• PROVIDED: 7 TREES, 15 SHRUBS

PLANT SCHEDULE

TREES AG	QTY 4	BOTANICAL / COMMON NAME ACER GINNALA / AMUR MAPLE	CONT B & B	<u>CAL</u> 2" CAL.	<u>SIZE</u>	
PD	3	PICEA GLAUCA DENSATA / BLACK HILLS SPRUCE	В&В		8-10° HT.	
DECIDUOUS TREES CP2	QTY 4	BOTANICAL / COMMON NAME CORNUS FLORIDA 'CHEROKEE PRINCESS' / CHEROKEE PRINCESS DOGWOOD	CONT B&B	<u>CAL</u> 2" CAL.	<u>SIZE</u>	
<u>SHRUBS</u> HL	<u>QTY</u> 10	BOTANICAL / COMMON NAME HYDRANGEA PANICULATA 'LITTLE LIME' / LITTLE LIME HYDRANGEA	CONT #3 CONT	EI	HI	
ID	8	ILEX GLABRA 'DENSA' / INKBERRY HOLLY	#3 CONT			
JA2	15	JUNIPERUS HORIZONTALIS 'ANDORRA' / ANDORRA JUNIPER	NO. 3 CONT.			
тн	14	TAXUS X MEDIA 'HICKSII' / HICKS ANGLO-JAPANESE YEW	#5 CONT			
<u>PERENNIALS</u> HA	<u>QTY</u> 15	BOTANICAL / COMMON NAME HOSTA X 'BLUE ANGEL' / BLUE ANGEL HOSTA	CONT #3 CONT	EI	HT	
GROUND COVERS JA	<u>QTY</u> 1,411	BOTANICAL / COMMON NAME JUNCUS X 'BLUE DART' / BLUE DART RUSH	CONT #1 POT			18" o.c.
LC	175	LIRIOPE SPICATA / CREEPING LILY TURF	#1 POT			18" o.c.
PA	15	PEROVSKIA ABROTANOIDES / RUSSIAN SAGE	#1 POT			36" o.c.

LANDSCAPE ARCHITECT This item has been electronically signed and sealed by Nolan Lee Miller using a Digital Signature and date. Printed copies of this document are not considered signed and sealed and the signature

must be verified on any electronic copies.